LOCAL NOTICE TO MARINERS

District: 11

CORRESPONDENCE TO: COMMANDER DISTRICT ELEVEN (DPW) COAST GUARD ISLAND BÙILDIŃG 50-2 ALAMEDA, CA 94501-5100

REFERENCES: COMDTPUB P16502.6, Light List Volume VI, 2017 Edition, U.S. Chart No.1 12th Edition, and Coast Pilot Volume 7 49th Edition. These publications, along with corrections, are available at: https://nauticalcharts.noaa.gov/

BROADCAST NOTICE TO MARINERS - Information concerning aids to navigation and waterway management promulgated through BNM HB-0012-23. SF-0135-23, LA-0106-23, and SD-0064-23 have been incorporated in this notice, or will continue if still significant.

SECTION I - SPECIAL NOTICES

This section contains information of special concern to the Mariner.

SUBMITTING INFORMATION FOR PUBLICATION IN THE LOCAL NOTICE TO MARINERS

BRIDGE INFORMATION- PROJECTS, DISCREPANCIES, CORRECTIONS & REGULATORY

A complete set of quidelines with examples and contact information can be found at http://www.pacificarea.uscq.mil/Our-Organization/District-11/Prevention-Division/LnmRequest/ or call Waterways Management Branch at 510-437-2929 or e-mail D11-SMB-D11-LNM@uscg.mil. Please provide all Local Notice to Mariners submissions 14 days prior to the start of operations

For all bridge related issues, including lighting, operation, obstructions, construction, demolition, etc. contact the Eleventh Coast Guard District Bridge Administrator 24 hour cell phone at 510-219-4366. Flotsam may accumulate on and near bridge piers and abutments. Mariners should approach all bridges with caution. A vessel delay at a drawbridge may be reported to the District Bridge Administrator by telephone, or by using the Delay_Report_11-2017.pdf included in the Enclosures section of this Local Notice to Mariners.

BRIDGE INFORMATION-COMMUNICATIONS PROTOCOL-BENICIA/MARTINEZ UPRR BRIDGE- CARQUINEZ STRAIT

All mariners requiring a bridge lift at the Benicia-Martinez Union Pacific Railroad Bridge, mile 7.0, over the Carguinez Strait, California, should follow the protocol in the document entitled "Coordination of Communications for Union Pacific Railroad Lift Operations." Mariners can download a copy of the document by selecting the link BENICIA-MARTINEZ RR BRIDGE under the QUICK LINKS section at https://www.pacificarea.uscq.mil/vtssf.

CALIFORNIA - SANTA BARBARA - TRAFFIC SEPARATION SCHEME (TSS) EXTENDED

In November of 2022, the International Maritime Organization (IMO) issued an adopted amendment, which goes into effect June 1, 2023. The amendment describes changes to the existing Traffic Separation Scheme (TSS) off Santa Barbara, CA. As a result of these changes, the Traffic Separation Scheme (TSS) has been extended westward. Please be advised that, per an agreement with the USCG Headquarters, NOAA cartographers used more accurate points expressed in degrees, minutes, seconds, and hundredths of seconds, rather than the derived IMO positions published in the IMO circular, which are slightly degraded in terms of accuracy. For details, please see Enclosure included in this Local Notice to Mariners.

18020 18022 18700 Charts:

CALIFORNIA – CALIFORNIA COAST-VOLUNTARY VESSEL SPEED REDUCTION

NOAA, U.S. Coast Guard and the Environmental Protection Agency request that all vessels 300 gross registered tons (GRT) or larger reduce speeds to 10 knots or less when transiting in the Vessel Speed Reduction off of San Francisco, Monterey, and Southern California from 1 May, 2023 until 15 December, 2023 to protect endangered whales. (See 2023 NOAA USCG EPA VSR.pdf in the enclosure section)These areas contain populations of endangered blue, humpback, and fin whales that are federally protected under the Federal Endangered Species Act (16 USC 1538 et seq.), the Marine Mammal Protection Act (to protect endangered whales 16 USC 1361 et seq.), and the National Marine Sanctuaries Act (16 USC 1431 et seq.). Vessels already transiting south of the northern Channel Islands are also encouraged to transit outside of the Area To Be Avoided to reduce the overlap of ships and endangered whales. Please report any collisions with whales or any observed injured or dead whales to the U.S. Coast Guard on VHF Channel 16. NOAA is asking for the public's help in tracking whales. Please report sightings through Whale Alert, a free application available at http://westcoast.whalealert.org/. For more information, contact Sean Hastings at (805) 705-1790 or email at sean.hastings@noaa.gov.

18640 18680 18700 18720 18740 Charts:



Week: 37/23

LNM: 20/23

LNM: 21/23

LNM: 17/21

CAUTION TO BE USED IN RELIANCE UPON AIDS TO NAVIGATION

The aids to navigation depicted on charts comprise a system of fixed and floating aids to navigation with varying degrees of reliability. Prudent mariners will not rely solely on any single aid to navigation, particularly a floating aid to navigation. With respect to buoys, the buoy symbol is used to indicate the approximate position of the buoy body and the sinker which secures the buoy to the seabed. The approximate position is used because of the practical limitations in positioning and maintaining buoys and their sinkers in precise geographical locations. These limitations include, but are not limited to, inherent imprecision in position fixing methods, prevailing atmospheric and sea conditions, slope of and the material making up the seabed, the fact that buoys are moored to sinkers by varying length of chain, and the fact that the buoy body and/or sinker positions are not under continuous surveillance, but are normally checked only during periodic maintenance visits which often occur more than a year apart. Due to the forces of nature, the position of the buoy body can be expected to shift inside and outside the charted symbol. The mariner is also cautioned that buoys may be extinguished or sound signals may not function as the result of natural causes, collisions, or other accidents. For the foregoing reasons, a prudent mariner must not rely completely upon the position or operation of floating aids to navigation, but will also utilize bearings from fixed objects and aids to navigation on shore. Furthermore, a vessel attempting to pass close aboard always risks collision with a vawing buoy or with the obstruction that the buoy marks.

NAVIGATION CENTER WEBSITE TRANSITION

The U.S. Coast Guard Navigation Center is going to transition the Navigation Center website to a new, enhanced version in the first quarter of 2022. As part of this transition, URLs will be updated across the site including URLs linked to PDFs. Therefore, once the transition is complete, legacy site URLS will no longer function, including bookmarked URLs and URLs used in automatic downloading of data and/or products. Outdated URLs will automatically redirect to the home page of the site, and from there you will be able to easily navigate to your preferred page.

Below are a few of the "old"/new URL pairs listed for your convenience. Please note that the new URLs will not be active until we launch the new website. Of course, once it is launched, the new URLs will be available for re-bookmarking. As a reminder, these are top level URLs that may contain additional links that you use.

This notice will be updated when the final launch date is determined and another notice will be issued to notify you when the site goes live. Questions/concerns may be directed to the NAVCENWebTEAM@uscg.mil.

Local Notices to Mariners (LNMs) Current URLs: https://www.navcen.uscg.gov/?pageName=InmMain Replacement: https://www.navcen.uscq.gov/local-notices-to-mariners-by-cq-district

Light Lists Annual Publication Current URLs: https://navcen.uscg.gov/?pageName=lightLists Replacement: https://www.navcen.uscq.gov/light-list-annual-publication

Light List - Weekly Current URLs: https://navcen.uscg.gov/?pageName=lightListWeeklyUpdates Replacement: https://www.navcen.uscg.gov/weekly-light-lists

Light List - Corrections Current URLs: https://navcen.uscg.gov/?pageName=lightListCorrections Replacement: https://www.navcen.uscg.gov/light-list-summary-of-corrections

LNM: 06/22 NORTHERN CALIFORNIA-SAN FRANCISCO-MILE ROCKS LIGHT-REDUCED NOMINAL RANGE Mile Rocks Light (LLNR 365) will have a temporarily reduced intensity of 5nm until further notice. Mariners are requested to transit the area with caution. For more details or comments contact LT Miranda Brumbaugh at 510-437-2978 or Miranda.E.Brumbaugh@uscg.mil.

LNM: 16/19 18007 18010 18020 18022 18640 18649 18680 Charts: SAFETY NOTICE - NAVIGATIONAL RANGE AND SECTOR LIGHTS ON ELECTRONIC CHARTS "The U.S. Coast Guard has become aware that the Range and Sector Light Characteristic labels are not displayed on Electronic Navigational

Charts (ENCs) when used in an Electronic Chart Display and Information System (ECDIS) due to limitations of the S-52 ECDIS display specification. Mariners may query the ENC data directly within ECDIS or refer to the Light List for complete information on Range and Sector Light Characteristics.'

LNM: 39/22

SOUTHERN CALIFORNIA - CHANNEL ISLANDS - AREA TO BE AVOIDED (ATBA) ENLARGED

In November of 2022, the International Maritime Organization (IMO) issued an adopted amendment, which goes into effect June 1, 2023. The amendment describes changes to the existing Area To Be Avoided (ATBA) around the Channel Islands, CA. As a result of these changes, the Area To Be Avoided (ATBA) has been significantly increased in size. Please be advised that, per an agreement with the USCG Headquarters, NOAA cartographers used more accurate points expressed in degrees, minutes, seconds, and hundredths of seconds, rather than the derived IMO positions published in the IMO circular, which are slightly degraded in terms of accuracy. For details, please see Enclosure included in this Local Notice to Mariners. LNM: 21/23

Charts: 18020 18022 18700 18720 18724 18725 18728 18729 18740

The Navy Port Operations Manager requests that vessels slow to 7 kts when a vessel is moored in restricted area (33 CFR 334.865) located on

SUBMITTING INFORMATION FOR PUBLICATION IN THE LOCAL NOTICE TO MARINERS

Coast Guard District Eleven Waterways upgrade to E-Mail capabilities. All future requests for article submission in the District Eleven Local Notice to Mariners are requested to be E-Mailed to D11-SMB-SMB-D11-LNM@uscg.mil at least two weeks prior to the operation. For more details or comments please contact District Eleven Waterways Management Branch at 510-437-2929 or e-mail D11-SMB-D11-LNM@uscg.mil. Coast Guard District Eleven requests all Local Notice to Mariners submissions be E-Mailed to our office at least 14 days prior to the start of operations for timely submittal and publication.

LNM: 17/21

SECTION II - DISCREPANCIES

This section lists all reported and corrected discrepancies related to Aids to Navigation in this edition. A discrepancy is a change in the status of an aid to navigation that differs from what is published or charted.

LLNR	Aid Name	Status	Chart No.	BNM Ref.	LNM St	LNM End
10	San Diego Bay Approach Lighted Whistle Buoy SD	RAC INOP	18772	SD-0070-22	38/22	
125	Long Beach Light	LT EXT	18749	LA-0148-20	49/20	
280	Point Sur Light	LT EXT	18680	SF-0085-23	19/23	
330	Pillar Point Harbor Approach Lighted Buoy PP	DAYMK MISSING	18680	SF-0081-23	17/23	
360	San Francisco Approach Lighted Whistle Buoy SF	RAC INOP	18649	SF-0040-22	17/22	
365	Mile Rocks Light	LT EXT	18649	SF-0099-22	44/22	
370	Point Bonita Light	SS INOP	18649	SF-0132-23	36/23	
450	Point Cabrillo Light	LT EXT	18620	HB-0009-23	28/23	
500	NOAA Environmental Lighted Buoy 46022	MISSING	18620		20/23	
1485	San Diego Bay Approach Lighted Whistle Buoy SD	RAC INOP	18772	SD-0070-22	38/22	
1493	San Diego Bay Approach Lighted Bell Buoy 4	LT IMCH	18772	SD-0074-22	41/22	
1535	Zuniga Jetty Light W	STRUCT DEST	18773	SD-0038-23	26/23	
2020	San Diego Bay Channel Lighted Buoy 34	OFF STA	18773	SD-0037-23	25/23	
2635	Ship Rock Light	LT EXT	18757	LA-0095-21	26/21	
2641	Isthmus Cove Harbor Reefs Light	STRUCT DMGD	18757	LA-0018-21	05/21	
2670	Santa Catalina Island West End Light	LT EXT	18757	LA-0113-19	34/19	
2810	Anaheim Bay Channel Buoy 7	OFF STA	18749	LA-0062-22	30/22	
3012	Long Beach Light	LT EXT	18749	LA-0148-20	49/20	
3117	Los Angeles Main Channel Lighted Buoy 11	REDUCED INT	18749	LA-0105-21	28/21	
3132	Terminal Island Channel Lighted Buoy 1	STRUCT DMGD	18749	LA-0027-22	16/22	
3330	Redondo Beach West Jetty Light 3	STRUCT DEST	18744	LA-0021-23	09/23	
3750	Santa Barbara Harbor Breakwater Light	SS INOP	18725	LA-0029-23	14/23	
3877	Morro Bay Rough Bar Warning Light	LT EXT	18703	LA-0027-23	12/23	
3970	Monterey Harbor Light 6	SS INOP	18685	SF-0064-20	27/20	
4130	Pillar Point Harbor Entrance Lighted Gong Buoy 1	SS INOP/STRUCT DMGD	18680	SF-0082-23	17/23	
4220	Point Bonita Light	SS INOP	18649	SF-0132-23	36/23	

SOUTHERN CALIFORNIA-SAN DIEGO BAY-MINIMIZE WAKE

the northeast side of North Island at 32-42-57N 117-11-22W, between San Diego Channel Lighted Buoy 20 (LLNR 1710) and San Diego Channel Lighted Buoy 22 (LLNR 1830). For more details or comments contact LT Rodriguez at 619-545-3232, Rigoberto.rodriguez3@navy.mil.

Chart 18773

DISCREPANCIES (FEDERAL AIDS)

LNM: 10/22

Daybeacon 6LT EXT/SS INOPSF-0012-2302/234830San Leandro Marina Channel Light 1LT EXT/SS INOPSF-0097-2324/235225Redwood Creek Light 11STRUCT DEST/TRLBSF-0097-2324/235430Berkeley Marina Channel Light 2LT EXT18650SF-0086-2240/225725Richmond Harbor Channel Light 9MISSING/TRLB18649SF-0098-2243/225845San Rafael Creek Light 3STRUCT DEST18653SF-0109-2327/235890San Pablo Bay Preferred ChannelSINKING18654SF-0122-2331/23						
4625 Oakland Outer Harbor Range A Rear Light LT EXT 18650 SF-0092-22 42/22 4655 Oakland Outer Harbor Light 13 MISSING/TRLB 18650 SF-0067-23 14/23 4680 Oakland Inner Harbor Light 10 MISSING/TRLB 18650 SF-0052-21 02/22 4684 Oakland Inner Harbor Light 10 MISSING/TRLB 18650 SF-0097-21 29/21 4684 Oakland Inner Harbor Turn Basin Light STRUCT DEST/TRUB 18650 SF-0033-22 15/22 4740 San Leandro Bay Airport Channel STRUCT DEST/TRUB 18650 SF-0097-23 24/23 4830 San Leandro Marina Channel Light 1 LT EXT/SS INOP SF-0012-23 02/23 5225 Redwood Creek Light 11 STRUCT DEST/TRLB SF-009-23 24/23 5430 Berkeley Marina Channel Light 2 LT EXT 18650 SF-019-23 21/23 5845 San Rafael Creek Light 3 STRUCT DEST 18654 SF-019-23 21/23 5890 San Pablo Bay Preferred Channel SINKING 18654 SF-0135-23 31/23 6040 Petaluma River Entrance Channel	4245	Mile Rocks Light	LT EXT	18649	SF-0099-22	44/22
4625 Oakland Outer Harbor Range A Rear Light LT EXT 18650 SF-0092-22 42/22 4655 Oakland Outer Harbor Light 13 MISSING/TRLB 18650 SF-0067-23 14/23 4660 Oakland Inner Harbor Light 10 MISSING/TRLB 18650 SF-007-21 29/21 4684 Oakland Inner Harbor Turn Basin Light STRUCT DMGD/TRLB 18650 SF-003-22 21/22 4740 San Leandro Bay Airport Channel STRUCT DEST/TRUB 18650 SF-0012-23 02/23 4730 San Leandro Marina Channel Light 1 LT EXT/SS INOP SF-0012-23 02/23 5225 Redwood Creek Light 11 STRUCT DEST/TRUB 18650 SF-008-22 43/22 5430 Berkeley Marina Channel Light 2 LT EXT 18650 SF-008-22 43/22 5430 Berkeley Marina Channel Light 3 STRUCT DEST/TRLB 18654 SF-019-23 21/23 5430 San Leandro Bay Preferred Channel STRUCT DEST 18655 SF-019-22 31/23 Light 4 Light 14 STRUCT DMGD/TRLB 18655 SF-013-23 31/23 6095 Mare Island Strait Lig	4610		DAYMK MISSING	18650	SF-0070-23	14/23
4655 Oakland Outer Harbor Light 13 MISSING/TRLB 18650 SF-0067-23 14/23 4680 Oakland Inner Harbor Light 10 MISSING/TRLB 18650 SF-0052-21 02/22 4684 Oakland Inner Harbor Turn Basin Light B STRUCT DMGD/TRLB 18650 SF-0033-22 15/22 4740 San Leandro Bay Airport Channel Daybeacon 6 STRUCT DEST/TRUB 18650 SF-0033-22 15/22 4830 San Leandro Marina Channel Light 1 LT EXT/SS INOP SF-0012-23 02/33 5225 Redwood Creek Light 11 STRUCT DEST/TRLB 18650 SF-0086-22 40/22 5725 Richmond Harbor Channel Light 2 LT EXT 18653 SF-019-23 27/23 5845 San Rafael Creek Light 3 STRUCT DEST 18654 SF-0135-23 31/23 Lighted Buoy F Lighted Buoy F 18654 SF-0135-23 31/23 Lighted Buoy F LT EXT 18655 SF-0135-23 32/23 6040 Petaluma River Entrance Channel Light 14 LT EXT 18655 SF-0135-23 02/23 6257 Suisun Bay Channel Light 23 LT EXT 18655	4625	Oakland Outer Harbor Range A Rear	LT EXT	18650	SF-0092-22	42/22
4684 Oakland Inner Harbor Turn Basin Light STRUCT DMGD/TRLB 18650 SF-0097-21 29/21 4740 San Leandro Bay Airport Channel STRUCT DEST/TRUB 18650 SF-0033-22 15/22 4830 San Leandro Marina Channel Light 1 LT EXT/SS INOP SF-0012-23 02/23 5225 Redwood Creek Light 11 STRUCT DEST/TRLB SF-0097-23 24/23 5430 Berkeley Marina Channel Light 2 LT EXT 18650 SF-0086-22 40/22 5725 Richmond Harbor Channel Light 9 MISSING/TRLB 18653 SF-012-23 21/23 5845 San Rafeel Creek Light 3 STRUCT DEST 18653 SF-019-23 27/23 5890 San Pablo Bay Preferred Channel SINKING 18654 SF-0122-23 31/23 Lighted Buoy E Light 14 STRUCT DMGD/TRLB 18655 SF-0132-23 91/23 6040 Petaluma River Entrance Channel LT EXT 18655 SF-0122-23 31/23 Lighted Buoy E Mare Island Strait Light 23 LT EXT 18656 SF-0122-23 30/23 6685 San Joaquin River Light 39 STRUCT DMGD/TRL	4655	5	MISSING/TRLB	18650	SF-0067-23	14/23
B San Leandro Bay Airport Channel STRUCT DEST/TRUB 18650 SF-0033-22 15/22 4830 San Leandro Marina Channel Light 1 LT EXT/SS INOP SF-0012-23 02/23 5225 Redwood Creek Light 11 STRUCT DEST/TRLB SF-0097-23 24/23 5430 Berkeley Marina Channel Light 2 LT EXT 18650 SF-008-22 40/22 5725 Richmond Harbor Channel Light 9 MISSING/TRLB 18649 SF-0098-22 43/22 5845 San Rafael Creek Light 3 STRUCT DEST 18653 SF-0109-23 27/23 5890 San Pablo Bay Preferred Channel SINKING 18654 SF-0135-23 37/23 6040 Petaluma River Entrance Channel LT EXT 18656 SF-0135-23 37/23 6095 Mare Island Strait Light 2 STRUCT DMGD/TRLB 18655 SF-0132-23 30/23 6240 Carquinez Strait Light 23 LT EXT 18656 SF-0132-23 30/23 6557 Suisun Bay Channel Light 24A MISSING/STRUCT DEST/TRLB 18656 SF-0102-20 30/23<	4680	Oakland Inner Harbor Light 10	MISSING/TRLB	18650	SF-0052-21	02/22
Daybeacon 6 San Leandro Marina Channel Light 1 LT EXT/SS INOP SF-0012-23 02/23 5225 Redwood Creek Light 11 STRUCT DEST/TRLB SF-0097-23 24/23 5430 Berkeley Marina Channel Light 2 LT EXT 18650 SF-0097-23 24/23 5430 Berkeley Marina Channel Light 2 LT EXT 18650 SF-0098-22 43/22 5725 Richmond Harbor Channel Light 9 MISSING/TRLB 18654 SF-0109-23 27/23 5845 San Rafael Creek Light 3 STRUCT DEST 18654 SF-0122-23 31/23 Light 14 Light 14 STRUCT DMGD/TRLB 18654 SF-0122-23 37/23 6095 Mare Island Strait Light 2 STRUCT DMGD/TRLB 18655 SF-0152-20 49/20 6240 Carquinez Strait Light 23 LT EXT 18656 SF-0108-23 26/23 6685 San Joaquin River Light 39 STRUCT DMGD/TRLB 18656 SF-0109-21 02/22 6830 San Joaquin River Light 19 STRUCT DMGD/TRLB 18661 SF-0109-21 02/22	4684	-	STRUCT DMGD/TRLB	18650	SF-0097-21	29/21
5225 Redwood Creek Light 11 STRUCT DEST/TRLB SF-0097-23 24/23 5430 Berkeley Marina Channel Light 2 LT EXT 18650 SF-0086-22 40/22 5725 Richmond Harbor Channel Light 9 MISSING/TRLB 18649 SF-0098-22 43/22 5845 San Rafael Creek Light 3 STRUCT DEST 18653 SF-0109-23 27/23 5890 San Pablo Bay Preferred Channel SINKING 18654 SF-0122-23 31/23 6040 Petaluma River Entrance Channel LT EXT 18654 SF-0152-20 49/20 6095 Mare Island Strait Light 2 STRUCT DMGD/TRLB 18655 SF-0152-20 49/20 6240 Carquinez Strait Light 23 LT EXT 18656 SF-0132-23 02/23 6685 San Joaquin River Light 39 STRUCT DMGD/TRLB 18656 SF-0134-23 36/23 6685 San Joaquin River Light 39 STRUCT DMGD/TRLB 18661 SF-0109-21 02/22 6830 San Joaquin River Deep Water Ship MISSING/TRLB 18661 SF-0102-20 36/23 7210 Sacramento River Deep Water Ship MISSING/T	4740	Daybeacon 6		18650	SF-0033-22	15/22
5430 Berkeley Marina Channel Light 2 LT EXT 18650 SF-0086-22 40/22 5725 Richmond Harbor Channel Light 9 MISSING/TRLB 18649 SF-0098-22 43/22 5845 San Rafael Creek Light 3 STRUCT DEST 18653 SF-0109-23 27/23 5890 San Pablo Bay Preferred Channel SINKING 18654 SF-0122-23 31/23 ighted Buoy E Entrance Channel LT EXT 18655 SF-0152-20 49/20 6095 Mare Island Strait Light 2 STRUCT DMGD/TRLB 18655 SF-0134-23 37/23 6095 Mare Island Strait Light 23 LT EXT 18656 SF-0134-23 36/23 6240 Carquinez Strait Light 24A MISSING/STRUCT DEST/TRLB 18656 SF-0134-23 36/23 6685 San Joaquin River Light 39 STRUCT DMGD/TRLB 18656 SF-0109-21 02/22 6830 San Joaquin River Light 39 STRUCT DMGD 18661 SF-0101-21 32/21 7235 Sacramento River Deep Water Ship MISSING/TRLB 18661 SF-0100-20 35/20 7240 Sacramento River Deep Water Ship </td <td>4830</td> <td>San Leandro Marina Channel Light 1</td> <td>LT EXT/SS INOP</td> <td></td> <td>SF-0012-23</td> <td>02/23</td>	4830	San Leandro Marina Channel Light 1	LT EXT/SS INOP		SF-0012-23	02/23
5725 Richmond Harbor Channel Light 9 MISSING/TRLB 18649 SF-0098-22 43/22 5845 San Rafael Creek Light 3 STRUCT DEST 18653 SF-0109-23 27/23 5890 San Pablo Bay Preferred Channel Lighted Buoy E SINKING 18654 SF-0122-23 31/23 6040 Petaluma River Entrance Channel Light 14 LT EXT 18654 SF-0135-23 37/23 6095 Mare Island Strait Light 2 STRUCT DMGD/TRLB 18655 SF-0152-20 49/20 6240 Carquinez Strait Light 23 LT EXT 18656 SF-008-23 02/23 6557 Suisun Bay Channel Light 24A MISSING/STRUCT DEST/TRLB 18656 SF-019-21 02/22 6830 San Joaquin River Light 39 STRUCT DMGD/TRLB 18661 SF-0109-21 02/22 6830 San Joaquin River Light 39 STRUCT DMGD 18661 SF-0109-23 30/23 7210 Sacramento River Deep Water Ship MISSING/TRLB 18661 SF-0101-21 32/21 7235 Sacramento River Deep Water Ship MISSING/TRLB 18661 SF-0107-20 35/20 7240 <td< td=""><td>5225</td><td>Redwood Creek Light 11</td><td>STRUCT DEST/TRLB</td><td></td><td>SF-0097-23</td><td>24/23</td></td<>	5225	Redwood Creek Light 11	STRUCT DEST/TRLB		SF-0097-23	24/23
5845San Rafael Creek Light 3STRUCT DEST18653SF-0109-2327/235890San Pablo Bay Preferred Channel Lighted Buoy ESINKING18654SF-0122-2331/236040Petaluma River Entrance Channel Light 14LT EXT18654SF-0135-2337/236095Mare Island Strait Light 2STRUCT DMGD/TRLB18655SF-0152-2049/206240Carquinez Strait Light 23LT EXT18656SF-008-2302/236557Suisun Bay Channel Light 24AMISSING/STRUCT DEST/TRLB18656SF-019-2102/226830San Joaquin River Light 39STRUCT DMGD/TRLB18656SF-0109-2102/226830San Joaquin River Light 39STRUCT DMGD18651SF-0119-2330/237210Sacramento River Deep Water Ship Channel Light 10MISSING/TRLB18661SF-0101-2132/217235Sacramento River Deep Water Ship Channel Light 15STRUCT DEST/TRLB18661SF-0102-035/207240Sacramento River Deep Water Ship Channel Light 16STRUCT DEST/TRLB18661SF-0127-1834/187260Sacramento River Deep Water Ship Channel Light 20MISSING/TRLB18661SF-0108-2105/237810Bodega Harbor Channel Light 6STRUCT DMGD/TRLBSF-0028-2108/237815Bodega Harbor Channel Light 6STRUCT DEST/TRLBSF-0046-2308/23	5430	Berkeley Marina Channel Light 2	LT EXT	18650	SF-0086-22	40/22
5890San Pablo Bay Preferred Channel Lighted Buoy ESINKING18654SF-0122-2331/236040Petaluma River Entrance Channel Light 14LT EXT18654SF-0135-2337/236095Mare Island Strait Light 2STRUCT DMGD/TRLB18655SF-0152-2049/206240Carquinez Strait Light 23LT EXT18656SF-008-2302/236557Suisun Bay Channel Light 24AMISSING/STRUCT DEST/TRLB18656SF-019-2102/226830San Joaquin River Light 39STRUCT DMGD/TRLB18656SF-0109-2102/226830San Joaquin River Light 39STRUCT DMGD18661SF-0119-2330/237210Sacramento River Deep Water Ship Channel Light 10MISSING/TRLB18661SF-0101-2132/217235Sacramento River Deep Water Ship Channel Light 15MISSING/TRLB18661SF-0127-1834/187240Sacramento River Deep Water Ship Channel Light 16STRUCT DEST/TRLB18661SF-0127-1834/187260Sacramento River Deep Water Ship Channel Light 20MISSING/TRLB18661SF-0108-2105/237810Bodega Harbor Channel Light 6STRUCT DMGD/TRLBSF-0028-2108/237815Bodega Harbor Channel Daybeacon 7STRUCT DEST/TRLBSF-0046-2308/23	5725	Richmond Harbor Channel Light 9	MISSING/TRLB	18649	SF-0098-22	43/22
Lighted Buoy ELT EXT18654SF-0135-2337/236095Mare Island Strait Light 2STRUCT DMGD/TRLB18655SF-0152-2049/206240Carquinez Strait Light 23LT EXT18656SF-008-2302/236557Suisun Bay Channel Light 24AMISSING/STRUCT DEST/TRLB18656SF-0134-2336/236685San Joaquin River Light 8STRUCT DMGD/TRLB18656SF-0109-2102/226830San Joaquin River Light 39STRUCT DMGD18661SF-0119-2330/237210Sacramento River Deep Water Ship Channel Light 10MISSING/TRLB18661SF-0101-2132/217235Sacramento River Deep Water Ship Channel Light 15MISSING/TRLB18661SF-0102035/207240Sacramento River Deep Water Ship Channel Light 16STRUCT DEST/TRLB18661SF-0127-1834/187260Sacramento River Deep Water Ship Channel Light 16MISSING/TRLB18661SF-0108-2105/237810Bodega Harbor Channel Light 6STRUCT DMGD/TRLBSF-0028-2108/237815Bodega Harbor Channel Daybeacon 7STRUCT DEST/TRLBSF-0046-2308/23	5845	San Rafael Creek Light 3	STRUCT DEST	18653	SF-0109-23	27/23
6040Petaluma River Entrance Channel Light 14LT EXT18654SF-0135-2337/236095Mare Island Strait Light 2STRUCT DMGD/TRLB18655SF-0152-2049/206240Carquinez Strait Light 23LT EXT18656SF-008-2302/236557Suisun Bay Channel Light 24AMISSING/STRUCT DEST/TRLB18656SF-0134-2336/236685San Joaquin River Light 8STRUCT DMGD/TRLB18656SF-0109-2102/226830San Joaquin River Light 39STRUCT DMGD18661SF-0119-2330/237210Sacramento River Deep Water Ship Channel Light 10MISSING/TRLB18656SF-0101-2132/217235Sacramento River Deep Water Ship Channel Light 15STRUCT DEST/TRLB18661SF-0100-2035/207240Sacramento River Deep Water Ship Channel Light 16MISSING/TRLB18661SF-0102-2102/237810Bodega Harbor Channel Light 6STRUCT DMGD/TRLBSF-0028-2108/237815Bodega Harbor Channel Daybeacon 7STRUCT DEST/TRLBSF-0028-2108/23	5890		SINKING	18654	SF-0122-23	31/23
6240Carquinez Strait Light 23LT EXT18656SF-0008-2302/236557Suisun Bay Channel Light 24AMISSING/STRUCT DEST/TRLB18656SF-0134-2336/236685San Joaquin River Light 8STRUCT DMGD/TRLB18656SF-0109-2102/226830San Joaquin River Light 39STRUCT DMGD18661SF-0119-2330/237210Sacramento River Deep Water Ship Channel Light 10MISSING/TRLB18656SF-0101-2132/217235Sacramento River Deep Water Ship Channel Light 15MISSING/TRLB18661SF-0127-1834/187240Sacramento River Deep Water Ship Channel Light 16STRUCT DEST/TRLB18661SF-0108-2105/237240Sacramento River Deep Water Ship Channel Light 16MISSING/TRLB18661SF-0108-2105/237810Bodega Harbor Channel Light 6STRUCT DMGD/TRLBSF-0028-2108/237815Bodega Harbor Channel Daybeacon 7STRUCT DEST/TRLBSF-0046-2308/23	6040	Petaluma River Entrance Channel	LT EXT	18654	SF-0135-23	37/23
6557Suisun Bay Channel Light 24AMISSING/STRUCT DEST/TRLB18656SF-0134-2336/236685San Joaquin River Light 8STRUCT DMGD/TRLB18656SF-0109-2102/226830San Joaquin River Light 39STRUCT DMGD18661SF-0119-2330/237210Sacramento River Deep Water Ship Channel Light 10MISSING/TRLB18656SF-0101-2132/217235Sacramento River Deep Water Ship Channel Light 15MISSING/TRLB18661SF-0100-2035/207240Sacramento River Deep Water Ship Channel Light 16STRUCT DEST/TRLB18661SF-0127-1834/187260Sacramento River Deep Water Ship Channel Light 20MISSING/TRLB18661SF-0108-2105/237810Bodega Harbor Channel Light 6STRUCT DMGD/TRLBSF-0028-2108/237815Bodega Harbor Channel Daybeacon 7STRUCT DEST/TRLBSF-0046-2308/23						
6685San Joaquin River Light 8STRUCT DMGD/TRLB18656SF-0109-2102/226830San Joaquin River Light 39STRUCT DMGD18661SF-0119-2330/237210Sacramento River Deep Water Ship Channel Light 10MISSING/TRLB18656SF-0101-2132/217235Sacramento River Deep Water Ship Channel Light 15MISSING/TRLB18661SF-0100-2035/207240Sacramento River Deep Water Ship Channel Light 15STRUCT DEST/TRLB18661SF-0127-1834/187260Sacramento River Deep Water Ship Channel Light 16MISSING/TRLB18661SF-0108-2105/237810Bodega Harbor Channel Light 6STRUCT DMGD/TRLBSF-0028-2108/237815Bodega Harbor Channel Daybeacon 7STRUCT DEST/TRLBSF-0046-2308/23	6095		STRUCT DMGD/TRLB	18655	SF-0152-20	49/20
6830San Joaquin River Light 39STRUCT DMGD18661SF-0119-2330/237210Sacramento River Deep Water Ship Channel Light 10MISSING/TRLB18656SF-0101-2132/217235Sacramento River Deep Water Ship Channel Light 15MISSING/TRLB18661SF-0100-2035/207240Sacramento River Deep Water Ship Channel Light 16STRUCT DEST/TRLB18661SF-0127-1834/187260Sacramento River Deep Water Ship Channel Light 16MISSING/TRLB18661SF-0108-2105/237810Bodega Harbor Channel Light 6STRUCT DMGD/TRLBSF-0028-2108/237815Bodega Harbor Channel Daybeacon 7STRUCT DEST/TRLBSF-0046-2308/23		Mare Island Strait Light 2	,			
7210Sacramento River Deep Water Ship Channel Light 10MISSING/TRLB18656SF-0101-2132/217235Sacramento River Deep Water Ship Channel Light 15MISSING/TRLB18661SF-0100-2035/207240Sacramento River Deep Water Ship Channel Light 16STRUCT DEST/TRLB18661SF-0127-1834/187260Sacramento River Deep Water Ship Channel Light 16MISSING/TRLB18661SF-0127-1834/187260Sacramento River Deep Water Ship Channel Light 20MISSING/TRLB18661SF-0108-2105/237810Bodega Harbor Channel Light 6STRUCT DMGD/TRLBSF-0028-2108/237815Bodega Harbor Channel Daybeacon 7STRUCT DEST/TRLBSF-0046-2308/23	6240	Mare Island Strait Light 2 Carquinez Strait Light 23	LT EXT	18656	SF-0008-23	02/23
Channel Light 10MISSING/TRLB18661SF-0100-2035/207235Sacramento River Deep Water Ship Channel Light 15STRUCT DEST/TRLB18661SF-0127-1834/187240Sacramento River Deep Water Ship Channel Light 16STRUCT DEST/TRLB18661SF-0127-1834/187260Sacramento River Deep Water Ship Channel Light 20MISSING/TRLB18661SF-0108-2105/237810Bodega Harbor Channel Light 6STRUCT DMGD/TRLBSF-0028-2108/237815Bodega Harbor Channel Daybeacon 7STRUCT DEST/TRLBSF-0046-2308/23	6240 6557	Mare Island Strait Light 2 Carquinez Strait Light 23 Suisun Bay Channel Light 24A	LT EXT MISSING/STRUCT DEST/TRLB	18656 18656	SF-0008-23 SF-0134-23	02/23 36/23
Channel Light 15STRUCT DEST/TRLB18661SF-0127-1834/187240Sacramento River Deep Water Ship Channel Light 16MISSING/TRLB18661SF-0127-1834/187260Sacramento River Deep Water Ship Channel Light 20MISSING/TRLB18661SF-0108-2105/237810Bodega Harbor Channel Light 6STRUCT DMGD/TRLBSF-0028-2108/237815Bodega Harbor Channel Daybeacon 7STRUCT DEST/TRLBSF-0046-2308/23	6240 6557 6685	Mare Island Strait Light 2 Carquinez Strait Light 23 Suisun Bay Channel Light 24A San Joaquin River Light 8	LT EXT MISSING/STRUCT DEST/TRLB STRUCT DMGD/TRLB	18656 18656 18656	SF-0008-23 SF-0134-23 SF-0109-21	02/23 36/23 02/22
Channel Light 16MISSING/TRLB18661SF-0108-2105/237260Sacramento River Deep Water Ship Channel Light 20MISSING/TRLB18661SF-0108-2105/237810Bodega Harbor Channel Light 6STRUCT DMGD/TRLBSF-0028-2108/237815Bodega Harbor Channel Daybeacon 7STRUCT DEST/TRLBSF-0046-2308/23	6240 6557 6685 6830	Mare Island Strait Light 2 Carquinez Strait Light 23 Suisun Bay Channel Light 24A San Joaquin River Light 8 San Joaquin River Light 39 Sacramento River Deep Water Ship	LT EXT MISSING/STRUCT DEST/TRLB STRUCT DMGD/TRLB STRUCT DMGD	18656 18656 18656 18661	SF-0008-23 SF-0134-23 SF-0109-21 SF-0119-23	02/23 36/23 02/22 30/23
Channel Light 20STRUCT DMGD/TRLBSF-0028-2108/237810Bodega Harbor Channel Light 6STRUCT DEST/TRLBSF-0046-2308/237815Bodega Harbor Channel Daybeacon 7STRUCT DEST/TRLBSF-0046-2308/23	6240 6557 6685 6830 7210	Mare Island Strait Light 2 Carquinez Strait Light 23 Suisun Bay Channel Light 24A San Joaquin River Light 8 San Joaquin River Light 39 Sacramento River Deep Water Ship Channel Light 10 Sacramento River Deep Water Ship Channel Light 15	LT EXT MISSING/STRUCT DEST/TRLB STRUCT DMGD/TRLB STRUCT DMGD MISSING/TRLB	18656 18656 18656 18661 18656	SF-0008-23 SF-0134-23 SF-0109-21 SF-0119-23 SF-0101-21	02/23 36/23 02/22 30/23 32/21
7815Bodega Harbor Channel Daybeacon 7STRUCT DEST/TRLBSF-0046-2308/23	6240 6557 6685 6830 7210 7235	Mare Island Strait Light 2 Carquinez Strait Light 23 Suisun Bay Channel Light 24A San Joaquin River Light 8 San Joaquin River Light 39 Sacramento River Deep Water Ship Channel Light 10 Sacramento River Deep Water Ship Channel Light 15 Sacramento River Deep Water Ship Channel Light 16	LT EXT MISSING/STRUCT DEST/TRLB STRUCT DMGD/TRLB STRUCT DMGD MISSING/TRLB MISSING/TRLB	18656 18656 18656 18661 18656 18661	SF-0008-23 SF-0134-23 SF-0109-21 SF-0119-23 SF-0101-21 SF-0100-20	02/23 36/23 02/22 30/23 32/21 35/20
	6240 6557 6685 6830 7210 7235 7240 7260	Mare Island Strait Light 2 Carquinez Strait Light 23 Suisun Bay Channel Light 24A San Joaquin River Light 8 San Joaquin River Light 39 Sacramento River Deep Water Ship Channel Light 10 Sacramento River Deep Water Ship Channel Light 15 Sacramento River Deep Water Ship Channel Light 16 Sacramento River Deep Water Ship Channel Light 16 Sacramento River Deep Water Ship Channel Light 20	LT EXT MISSING/STRUCT DEST/TRLB STRUCT DMGD/TRLB STRUCT DMGD MISSING/TRLB MISSING/TRLB STRUCT DEST/TRLB MISSING/TRLB	18656 18656 18651 18651 18651 18661	SF-0008-23 SF-0134-23 SF-0109-21 SF-0119-23 SF-0101-21 SF-0100-20 SF-0127-18	02/23 36/23 02/22 30/23 32/21 35/20 34/18 05/23
8500 Lake Tahoe Buoy V MISSING SF-0130-23 35/23	6240 6557 6685 6830 7210 7235 7240 7260 7810	Mare Island Strait Light 2 Carquinez Strait Light 23 Suisun Bay Channel Light 24A San Joaquin River Light 8 San Joaquin River Light 39 Sacramento River Deep Water Ship Channel Light 10 Sacramento River Deep Water Ship Channel Light 15 Sacramento River Deep Water Ship Channel Light 16 Sacramento River Deep Water Ship Channel Light 16 Sacramento River Deep Water Ship Channel Light 20 Bodega Harbor Channel Light 6	LT EXT MISSING/STRUCT DEST/TRLB STRUCT DMGD/TRLB STRUCT DMGD MISSING/TRLB MISSING/TRLB MISSING/TRLB STRUCT DMGD/TRLB	18656 18656 18651 18651 18651 18661	SF-0008-23 SF-0134-23 SF-0109-21 SF-0119-23 SF-0101-21 SF-0100-20 SF-0127-18 SF-0108-21 SF-0028-21	02/23 36/23 02/22 30/23 32/21 35/20 34/18 05/23 08/23
	6240 6557 6685 6830 7210 7235 7240 7260 7810	Mare Island Strait Light 2 Carquinez Strait Light 23 Suisun Bay Channel Light 24A San Joaquin River Light 8 San Joaquin River Light 39 Sacramento River Deep Water Ship Channel Light 10 Sacramento River Deep Water Ship Channel Light 15 Sacramento River Deep Water Ship Channel Light 16 Sacramento River Deep Water Ship Channel Light 16 Sacramento River Deep Water Ship Channel Light 20 Bodega Harbor Channel Light 6	LT EXT MISSING/STRUCT DEST/TRLB STRUCT DMGD/TRLB STRUCT DMGD MISSING/TRLB MISSING/TRLB MISSING/TRLB STRUCT DMGD/TRLB	18656 18656 18651 18651 18651 18661	SF-0008-23 SF-0134-23 SF-0109-21 SF-0119-23 SF-0101-21 SF-0100-20 SF-0127-18 SF-0108-21 SF-0028-21	02/23 36/23 02/22 30/23 32/21 35/20 34/18 05/23 08/23
	6240 6557 6685 6830 7210 7235 7240 7260 7810 7815	Mare Island Strait Light 2 Carquinez Strait Light 23 Suisun Bay Channel Light 24A San Joaquin River Light 8 San Joaquin River Light 39 Sacramento River Deep Water Ship Channel Light 10 Sacramento River Deep Water Ship Channel Light 15 Sacramento River Deep Water Ship Channel Light 16 Sacramento River Deep Water Ship Channel Light 16 Bodega Harbor Channel Light 6	LT EXT MISSING/STRUCT DEST/TRLB STRUCT DMGD/TRLB STRUCT DMGD MISSING/TRLB MISSING/TRLB STRUCT DEST/TRLB STRUCT DMGD/TRLB STRUCT DMGD/TRLB	18656 18656 18651 18651 18651 18661	SF-0008-23 SF-0134-23 SF-0109-21 SF-0119-23 SF-0101-21 SF-0100-20 SF-0127-18 SF-0108-21 SF-0028-21 SF-0028-21 SF-0046-23	02/23 36/23 02/22 30/23 32/21 35/20 34/18 05/23 08/23

DISCREPANCIES (FEDERAL AIDS) CORRECTED

LLNR	Aid Name	Status	Chart No.	BNM Ref.	LNM St	LNM E

None

DISCREPANCIES (PRIVATE AIDS)

LLNR	Aid Name	Status	Chart No.	BNM Ref.	LNM St	LNM End
20	Ocean Beach Pier Fog Sound Signal	SS INOP	18765	SD-0002-19	05/19	
158	Scripps Waverider Lighted Research Buoy 092	OFF STA	18746		45/18	
505	Scripps Waverider Lighted Research Buoy 168	LT EXT	18620	HB-0003-22	14/22	
1665	Americas Cup Harbor Daybeacon 2	STRUCT DEST/TRUB	18773	SD-0001-22	02/22	
2056	Sweetwater Channel Light 6	STRUCT DEST	18773	SD-0087-22	47/22	
2070	Coronado Cays Channel Daybeacon 3	STRUCT DEST	18773	SD-0098-17	36/17	
2090	Coronado Cays Channel Light 7	STRUCT DEST/TRUB	18773	SD-0046-22	31/22	
2159.1	Chula Vista Channel Shoal Light B	STRUCT DEST	18773	SD-0021-23	14/23	
2288	Scripps Waverider Lighted Research Buoy 220	OFF STA	18765	SD-0041-20	30/20	
2289.1	Scripps Waverider Lighted Research Buoy 100	OFF STA	18765		22/20	

lone	54465			2.1111(011		
PLATFORM DISCREPANCIES CORRECTED Name Status Position BNM Ref. LNM St LNM End						
lone						
PLATFORM DIS Name	CREPANCIES Status		Position	BNM Ref.	LNM St LNM	l Er
one						
	Aid Name	Status	Chart No	b. BNM Ref.	LNM St LNN	<u>1 E</u>
	S (PRIVATE AIDS) CORRECTED					
8591.1	Lake Tahoe NASA-JPL Lighted Research Buoy TB2	Status Unreported			37/22	
8325	Pacific Gas and Electric Dike Light	LT EXT		HB-0009-21	20/21	
6677	Antioch Marina Entrance Light 1	LT IMCH	18656		18/23	
6645.5	Delta Diablo Outfall Lighted Buoy	LT EXT		SF-0005-22	02/22	
6624	New York Slough Koch East Light	LT EXT			39/18	
6623	New York Slough Koch West Light	LT IMCH			39/18	
5877.2	Buoy 2 San Rafael Rock Quarry Mooring Buoy C	MISSING	18653		36/18	
5662	Buoy 1 Southampton Shoal Outfall Lighted	LT EXT	18653	SF-0059-21	14/21	
5661	Buoy 1 Southampton Shoal Outfall Lighted	STRUCT DMGD	18653	SF-0126-22	52/22	
5661	Buoy 1 Southampton Shoal Outfall Lighted	MISSING/TRLB	18653	SF-0029-20	18/21	
4020.1 5661	Mooring Buoy B Southampton Shoal Outfall Lighted	LT EXT/RAC INOP	18653		04/20	
4827.1	San Francisco Bay Anchorage 9 Lighted Mooring Buoy A San Francisco Bay Anchorage 9 Lighted	LT EXT	18650 18650		04/20 04/20	
4826.2 4827.1	, 5	LT EXT	18650		44/21 04/20	
4826.15 4826.2	Bay Farm Island Light 3 Bay Farm Island Light 4	LT EXT	18650		04/19 44/21	
4826	Bay Farm Island Light 1	LT EXT	18650		05/19	
4578	South Beach Harbor South Entrance Light 1	LT EXT	18650		33/20	
4577	Light 2 South Beach Harbor North Entrance Light 1	LT EXT	18650	SF-0046-21	10/21	
4576	D Fog Signal South Beach Harbor North Entrance	LT EXT	18650	SF-0047-21	11/21	
4445	San Francisco-Oakland Bay Bridge Pier	SS INOP	18650	SF-0034-23	34/23	
4402	Richardson Bay Daybeacon 9	STRUCT DMGD	18649	SF-0086-18	23/18	
4401	Buoy A Richardson Bay Daybeacon 8	DAYMK DMGD	18653		15/20	
3972.1	Monterey Harbor Junction Lighted	Status Unreported	18685	SF-0039-23	06/23	
3420	Hyperion Lighted Gong Buoy 10 ES	LT EXT	18744		16/20	
3400	El Segundo NRG Energy Buoy 6ES	SINKING	18744	LA-0153-21	39/21	
3339.2	Mooring Buoy REDONDO HARBOR LIGHT	LT EXT	18744	LA-0181-18	52/18	
2871	Long Beach Harbor Brusco Lighted	LT EXT	18749	LA-0009-21	03/21	
2764.4	Catalina Sea Ranch SE Buoy	MISSING	18746	LA-0001-22	03/22	
2289.4	Scripps "CORDC" Lighted Research Buoy	MISSING	18765		22/20	

SECTION III - TEMPORARY CHANGES and TEMPORARY CHANGES CORRECTED

This section contains temporary changes and corrections to Aids to Navigation for this edition. When charted aids are temporarily

relocated for dred	ging, testing, evaluation, or	marking an obstruction, a temporary correction new position.	ection shall be listed in	n Section IV giving	g the	
TEMPORARY CHAN	IGES					
LLNR	Aid Name	Status	Chart No.	BNM Ref.	LNM St	LNM End
280	Point Sur Light	Reduced Intensity	18680	SF-0105-20	35/20	
TEMPORARY CHAN	IGES CORRECTED					
LLNR	Aid Name	Status	Chart No.	BNM Ref.	LNM St	LNM End
None						
PLATFORM TEMPO	RARY CHANGES					
Name		Status	Position	BNM Ref.	LNM St	LNM End
None						
	RARY CHANGES CORREC	TED				
			Desition			
Name None		Status	Position	BNM Ref.	LNM St	LNM End
This section con		SECTION V - ADVANCE NOT roved projects, changes to aids to navigati ariners are advised to use caution while tra	on, or upcoming temp	oorary changes su	ch as dredg	ing, etc.
		SUMMARY OF ADVANCED APPROV	ED PROJECTS			
Approved Project(s None	5)			Project Date	<u>Ref. L</u>	<u>.NM</u>
Advance Notice(s)	-					
CALIFO	RNIA-SAN FRANCISCO TO	O SAN DIEGO-REMOVAL OF RACONS O	ON AIDS TO NAVIGA	TION		
signals and that this equipment, i	they are no longer considere it will be coordinated with se	RACONs from aids to navigation located alo ed necessary for safe navigation of the wa ervicing and discrepancy responses. The re o Mariners as Chart and Light List correction	terways. While there i emoval of the RACONs	is no specific time s will be announce	line for the	removal of
Harding Rock Lig Los Angeles App Long Beach Char	hted Buoy HR (LLNR 4330): roach Channel Lighted Whis nnel Approach Lighted Whist	y SF (LLNR 360): 37-44-59.761N 122-41-3 : 37-50-17.661N 122-26-45.579W tle Buoy 3 (LLNR 3107): 33-41-16.012N 1 tle Buoy LB (LLNR 3010): 33-41-24.013N 3 oy SD (LLNR 10): 32-37-20.204N 117-14-4	18-14-24.050W 118-11-01.050W			
		to the Coast Guard District office with an avigation should continue to be reported t			3-D11-LNM@	ouscg.mil.
Charts: 180	07 18010 18022 1864	40 18649 18650 18680 18746 18	3749 18765 18772	2 LNM:	33/23	
		SECTION VI - PROPOSED O	HANGES			

Periodically, the Coast Guard evaluates its system of aids to navigation to determine whether the conditions for which the aids to navigation were established have changed. When changes occur, the feasibility of improving, relocating, replacing, or discontinuing aids are considered. This section contains notice(s) of non-approved, proposed projects open for comment. SPECIAL NOTE: Mariners are requested to respond in writing to the District office unless otherwise noted (see banner page for address).

33-42-25N 118-19-55W 33-39-47N 118-21-36W 33-41-13N 118-24-40W 33-43-48N 118-22-48W

33-26-33N 118-26-55W 33-25-33N 118-23-59W 33-25-36N 118-21-19W 33-29-14N 118-18-35W 33-31-35N 118-23-31W 33-28-10N 118-26-55W

OPAREA2:

Proposed Change Notice(s) SOUTHERN CALIFORNIA - LOS ANGELES - BUOY DISESTABLISHMENT The U.S. Coast Guard is proposing to permanently disestablish the Los Angeles East Basin Channel Buoy 4. The aid is in the approximate position: 33-46-21N, 118-14-55W. For more details or comments, contact no later than 25 October, 2023 to LTJG Samantha Hu at 510-437-2983 or Samantha.G.Koval@uscg.mil.

SOUTHERN CALIFORNIA-SAN MATEO-SAN MATEO LIGHT The U.S. Coast Guard is proposing to permanently disestablish the San Mateo Point Light LLNR 80. The aid is in position: 33-23-18.241N, 117-35-44.642W. Direct any questions, comments, or feedback no later than October 31, 2023 to LTJG Samantha Hu at 510-437-2983 or Samantha.G.Koval@uscg.mil.

Charts: 501 18020 18022 18740 18774

(LLNR 3750). This device will allow the mariner to activate the installed sound signal by keying on a VHF-FM radio microphone six times at the designated frequency for the AtoN (83A). Please direct questions, comments, or concerns no later than 27 October, 2023 to LTJG Samantha Hu at 510-437-2983 or Samantha.G.Koval@uscg.mil. Charts: 18720 18725 LNM: 30/23

SOUTHERN CALIFORNIA-SANTA BARABARA-SANTA BARBARA HARBOR BREAKWATER LIGHT

SECTION VII - GENERAL This section contains information of general concern to the Mariners. Mariners are advised to use caution while transiting these areas.

ANNOUNCEMENT – U.S. Coast Pilot® 7 and U.S. Coast Pilot® -NEW EDITIONS-Spring 2023

PUBLICATION-National Oceanic Atmospheric Administration (NOAA) - U.S. Coast Pilot 7, Pacific Coast:

California, 55th Edition, 2023, has been issued and is ready for free download and weekly updates at

www.nauticalcharts.noaa.gov/publications/coast-pilot/index.html.

Only Print-on-Demand (POD) bound copies are available for purchase; visit nauticalcharts.noaa.gov/publications/print-agents.html#coast-pilot. The 2023 Edition cancels the preceding 2022 Edition, and incorporates all previous corrections.

NEW LAUGHLIN-BULLHEAD CITY BRIDGE- Work continues on the construction of the new bridge in position 35-03-17N 114-36-45W. Work is being conducted Monday through Friday, 0630 to 1430, until 03 Oct, 2023. The bridge completely spans the river. The center of the navigation span provides 30 ft of vertical clearance at ordinary high water and the centerline is marked on the upstream and downstream sides with two green center channel lights. The access pads on the Arizona and Nevada side have been reduced exposing piers of the new bridge. The upriver and downriver ends of the piers, as well as the channel ward side of middle pier, and the upriver and downriver in-ward tip of the Nevada side access pad and the downriver inward tip of the Arizona side access pad are lit at night with steady burning red lights, visible at 2,000 yards by approaching vessels. A fourth red light will be installed on the northeast side of the river to mark the area to keep vessels out (see RockAccessPad_Lighting02.pdf at the end of this notice). Approximately 117 feet of horizontal clearance is provided in the center of the river during construction. For on-site conditions contact 702-455-6030 or 702-817-7088, or 702-286-0137. For further information contact the Coast Guard Bridge Office at 510- 437-3515.

Boeing will be conducting operational autonomous unmanned underwater vehicle (UUV) from 7 August, 2023 until 30 September, 2023 in the vicinity the Port of Los Angeles in the areas bound by the following coordinates:

M/V AMERICAN ISLANDER will be on scene and monitoring VHF-FM Chan. 14 & 16. Mariners are requested to keep 1 Nautical Mile from the UUV and M/V AMERICAN ISLANDER. Mariners are requested to transit the area with caution. For more details or comments contact Greg Gaskey at 253-229-

8809. Chart 18022

CALIFORNIA-OFFSHORE CALIFORNIA-SUVERY OPERATIONS

ARIZONA/NEVADA-COLORADO RIVER-BRIDGE

CALIFORNIA -PORT OF LOS ANGELES -UNMANNED UNDERWATER VEHICLE

OPAREA1:

LNM: 22/23

LNM: 21/23

LNM: 31/23

LNM: 30/23

Ref. LNM

The U.S. Coast Guard is planning to install a Mariner Radio Activated Sound Signal (MRASS) device on Santa Barbara Harbor Breakwater Light

Closing Docket No.

LNM: 32/23

PROPOSED WATERWAY PROJECTS OPEN FOR PUBLIC COMMENT

18751

Proposed Project(s)

Chart

None

SAILDRONE, INC. is conducting oceanographic research with Uncrewed Surface Vehicles (USVs), called SAILDRONE EXPLORERS off the coast of California, Oregon and Washington during the months from July through September 2023. SAILDRONE EXPLORERS are 23 feet in length, 16 ft tall, orange in color, have a white all around light on top of the wing and are marked "SAILDRONE". Three of these vehicles will be following 30 Nautical mile long transects starting 5 nm from shore and running perpendicular to shore on an east/west or west/east course. Saildrone vehicles are uncrewed, wind and solar powered, and will have limited maneuverability during survey operations. Mariners are requested to remain greater than 500 meters away from the research equipment and to transit the area with caution. For more details or comments contact Saildrone at 510722-

Mooring is described as two-tone (yellow and blue), cylindrical surface buoy, marked UCSD RESEARCH. The buoy is about 2ft tall and 2 ft diameter,

will consist of approximately 100 total vessels racing on a course near La Paz County Park. Mariners are requested to transit the area with caution.

involve approximately 25 vessels & 100 swimmers meeting in Thompson Bay Lake Havasu and transiting to 3 Dunes Lake Havasu. Mariners are

each day. The event will involve approximately 150 total participants on personal watercraft racing on a course south of Havasu Riviera Marina.

2023 from 7:00am to 7:00pm. The event will involve a freestyle PWC competition on a closed course in the Bridgewater Channel, south of London

Mariners are requested to transit the area with caution. For further comments or details contact hegaliher@ucsd.edu or chief scientist

Charts: 18600 18620 18640 18680 18700 18720

6070 or missioncontrol@saildrone.com.

14-26 September, 2023 in positions:

Mooring Development: 33-55-10N 125-02-60W

36-10-00N 125-06-00W 35-55-00N 125-03-00W 35-39-00N 124-58-00W 35-23-00N 124-54-00W 35-46-00N 124-45-00W 35-58-00N 124-43-00W 36-08-00N 124-52-00W 35-51-00N 125-22-00W

CALIFORNIA-OFFSHORE-OCEANOGRAPHIC OPERATIONS The Scripps Institution of Oceanography research vessel SALLY RIDE (Call Sign WSAF) will conduct surface to floor oceanographic operations from

LOWER COLORADO RIVER - PARKER, AZ - MARINE EVENT The Arizona Dragboat Association will be sponsoring the 2023 ADBA Octoberfest 6-8 October, 2023 from 8:00am to 5:30pm each day. The event

LOWER COLORADO RIVER - PARKER, AZ - MARINE EVENT Cheetah Powerboats & Zanita Mazzola will be sponsoring the Cheetah Regatta on 23 September, 2023 from 7:00am to 5:00pm. The event will

LOWER COLORADO RIVER - LAKE HAVASU-AZ - MARINE EVENT The Full Throttle WaterX Rd4 consisting of 80 personal watercrafts participating in a closed course race will be held on Havasu Landing Resort

LOWER COLORADO RIVER-LAKE HAVASU-MARINE EVENT Pro Watercross will be sponsoring the Pro Watercross International Cup on 26 September, 2023 until 2 October, 2023 from 8:30am to 5:00pm

LOWER COLORADO RIVER-LAKE HAVASU-MARINE EVENT The World Wake Association will be sponsoring the Nautique Southwest Regatta on 24 September, 2023 from 12:00pm to 4:00pm. The event will

LOWER COLORADO RIVER-LAKE HAVASU-MARINE EVENT Jet Jam Racing will be sponsoring the Best of the West Series Finals personal watercraft (PWC) race on 14-17 September, 2023 from 6:00am to

The Freestyle Personal Watercraft Association (FPWCA) will be sponsoring the Fall Round - U.S. Freestyle Championship event on 30 September,

LOWER COLORADO RIVER-LAKE HAVASU, AZ- MARINE EVENT

The exact timing and location of each station will depend on operational concerns and weather conditions. During over-the-side operations, vessel will be restricted in ability to maneuver; all traffic requested to give SALLY RIDE a wide berth. R/V SALLY RIDE will monitor VHF-FM chan. 13 & 16.

LNM: 24/23

LNM: 36/23

LNM: 37/23

LNM: 37/23

LNM: 37/23

INM: 33/23

LNM: 33/23

LNM: 33/23

Bridge. Mariners are requested to transit the area with caution. For further comments or details, contact Vaclav Zacek at 928-412-2976. LNM: 33/23

CALIFORNIA-OFFSHORE CALIFORNIA-SUVERY OPERATIONS

ajlucas@ucsd.edu. Chart 18640

with a top-side structure that has a couple of beacons (iridium and an amber flasher).

For more information or comments, contact Jeremy Denny at 602-614-0560.

Havasu Lake, CA Colorado River and Lake Havasu 22-24 September, 2023 from 9:00am to 5:00pm. Mariners are requested to transit the area with caution. For more information or comments, contact Deegan Newton at 562-756-6268.

requested to transit the area with caution. For more details or comments, contact Zanita Mazzola at 520-591-8966.

Mariners are requested to transit the area with caution. For further comments or details, contact AJ Handler at 585-330-0742.

7:00pm each day. The event will involve approximately 120 participants racing on a closed course in the vicinity of Crazy Horse Campgrounds. Mariners are requested to transit the area with caution. For more details or comments, contact Monte Hughes at 360-349-1341.

LOWER COLORADO RIVER-LAKE HAVASU-MARINE EVENT

involve approximately 20 vessels participating in an amateur wakeboarding contest offshore of Skier's Island, located at approximately 34-25-46N 114-19-16W. Mariners are requested to transit the area with caution. For further comments or details, contact Corrie Wilson at 931-267-6303.

The Lake Havasu Divers Association will be sponsoring the 12th Annual Bridgewater Channel Underwater Cleanup on 21 October, 2023 from 7:00am to 11:00am. The event will involve approximately 30-50 divers participating in an underwater cleanup encompassing the area just south of London Bridge to the southern end of the Bridgewater Channel. A special local regulation will be in effect, vessels will be prohibited from entering the event area during this time. For more information or comments, contact Kathy Weydig at 928-230-9796.

NORTHER CALIFORNIA-DELTA & RIVERS-SACRAMENTO RIVER-BRIDGE TOWER DRAWBRIDGE- The drawspan will be secured in the closed-to-navigation position for a community event from 7:00am to 4:00pm on 30 September, 2023. The bridge provides 30' vertical clearance above mean high water when closed. Vessels that can transit the bridge in the closed position may continue to do so at any time. For more details or comments, contact the Coast Guard Bridge Office at 510-437-3515. Chart 18662 INM: 37/23

Chart 18685 LNM: 33/22

30 November, 2023 from 6:00am to 5:00pm. Spud Barge CB2, HITACHI 870 Excavator, LITTLE CINDY Material Barge Tec-36 Material Barge and Work Skiffs will be onsite to complete the demolition and monitoring VHF-FM CHAN. 71. Mariners are requested to transit the area with caution. For more information contact Matt Bramlett at 925-818-2324.

NORTHERN CALIFORNIA- SACRAMENTO RIVER- LEVEE CONSTRUCTION The Dutra Group will be conducting levee construction along the Sacramento River between Tower Bridge and Freeport Bridge in Sacramento from 1 July, 2023 until 30 November, 2023 during daylight hours. Crane Barge TM20, Crange Barge KELSO, and Crane Barge #1, along with a work boat and tug boat will be monitoring VHF-FM Chan. 9, 16 & 68. Mariners are requested to transit the area with caution. For more details or comments

NORTHERN CALIFORNIA- SACRAMENTO RIVER-MARINE CONSTRUCTION The Dutra Group will be conducting marine construction south side of the Sacramento River bordering Brannan Island between River Mile 14.60 and 17.34, between the Sacramento River and Cache Slough River mouth to Ramos CFN in Isleton from 2 August, 2023 until 31 December, 2023. The Crane Barge 1 (50'x150') equipped with a 390' Long Reach Excavator along with a tugboat and miscellaneous small skiffs will be utilized on the project. The crane barge will be spudded at various locations during construction within the construction area. The material barge will be in transit from the San Rafael Rock Quarry. The material barges will be moored onsite while waiting to be offloaded or transported back to the quarry. The crane barge, as well as the workboats will mobilize from Dutra's Rio Vista Yard to the Sacramento River project site. Work will occur during daylight hours but towing of material supply barges and maneuvering of the spud barge outside of the construction area may continue at all hours. At the end of each shift, crane barges will be spudded in with flashers on all corners along with all other marine equipment. The Crane Barge crews will monitor VHF-FM CHAN. 9, 16 & 68A, or can be reached by calling 707-333-5029. The upstream and downstream corners of each barge will be lighted at night with steady burning red lights. Mariners are advised to use extreme caution while transiting the construction site. Mariners are

Salt River Construction Corporation will be conducting dredging operations in the Richardson Bay Marina, Sausalito, County of Marin at 37-52-38N 122-30-11W on 31 July, 2023 through 30 November, 2023. The self-contained dredge/dump barges No. 1, No. 2, Tugboat "P CAY" (call sign WDM4874) and the Tugboat "SPRINGER" (call sign WDH5205) will be on the scene and monitoring VHF chan. 13, 14, & 78. There will be no temporary mooring piles or anchor balls placed by Salt River Construction outside the channel entrance of the Richardson Bay Marina. However, SRCC will be placing a 300' silt curtain/debris boom along the East side of the Marina, per Regulatory requirements. This boom will not affect navigation in the area. Mariners are requested to transit the area with caution. For details or comments contact Rick Moseley at 415-435-1024.

NORTHERN CALIFORNIA-ALAMEDA TO PIONEER SEAMOUNT AREA-SEA TRIALS SAILDRONE, INC. is conducting offshore oceanographic research survey testing and will operate up to five Unmanned Surface Vehicles called SAILDRONE Explorers and SAILDRONE Voyagers until 30 September, 2023, in the Pioneer Seamount area. The operations will be conducted within

37-22.00N 123-08.40W 37-15.00N 123-08.40W 37-15.00N 123-19.80W Survey Site 2: 37-31.00N 122-57.00W 37-28.00N 123-04.00W 37-26.00N 122-53.00W 37-23.00N 123-00.00W

The Saildrone Explorer is 23 feet long, 16 feet tall, painted orange with a white all-around light on top and marked SAILDRONE. The Saildrone Voyager is 33 feet long, 21 feet tall and painted orange or gray and marked SAILDRONE. Saildrones will broadcast AIS and travel at a speed up to 5 knots. Mariners are requested to transit the area with caution and maintain a 500 meters separation from the Saildrone. For more details or comments contact Saildrone mission control at missioncontrol@saildrone.com or 510-722-6070.

Charts: 18640 18680

NORTHERN CALIFORNIA - SANTA CRUZ - WAVERIDER BUOY

A Waverider buoy has been deployed at 36-56-04N 122-02-02W near Santa Cruz, CA. The buoy will be used for wave measurements to aid the Coastal Data Information Program. For questions, contact Ross Timmerman at 619-818-8387.

Silverado Contractors, Inc. will commence demolition in the San Francisco Bay, Point San Pablo at 37-57-48N 122-25-45W from 10 July, 2023 until Chart 18653

contact Scott Brooks at 707-333-5029. Chart 18661

urged to transit at their slowest safe speed to minimize wakes. For more details or comments contact William Ng at 707-231-6862.

the following coordinates: Survey Site 1: 37-22.00N 123-19.80W

NORTHERN CALIFORNIA- SAUSALITO- DREDGING OPERATIONS

LNM: 37/23

LNM: 26/23

LNM: 21/23

LNM: 29/23

LNM: 31/23

LNM: 10/23

LOWER COLORADO RIVER-LAKE HAVASU, AZ- MARINE EVENT

NORTHERN CALIFORNIA -SAN FRANSICO BAY- DEMOLITION

Manson Construction Co. will be conducting marine construction to the wharf at Alcatraz Island at 37-49-36N 122-25-15W. Construction will beain on 23 January, 2023 and be completed on 04 October, 2025. During construction DB HAGAR will be utilizing divers during low tide. Tug WESTAR will be assisting DB HAGAR and monitoring VHF-FM Chan. 13 and 16. Mariners are requested to transit the area with caution. For more details or comments contact Matt Lehmann at 510-529-1583.

NORTHERN CALIFORNIA-CACHE SLOUGH-MARINE CONSTRUCTION The Dutra Group will be conducting marine construction along Hastings Island facing Cache Slough down to the Hastings Island Bridge. Construction will begin 29 August, 2023 until 31 December, 2023.CRANE BARGE 1 along with a tugboat and skiffs will be monitoring VHF-FM Chan. 9, 16 and 68A. A material barge will transit from the San Rafael Rock Quarry to the construction site. Mariners are requested to transit the area with caution. For more details or comments contact William Ng at 707-231-6862. LNM: 34/23

CAPITAL CITY HWY (Route 51) BRIDGE-Caltrans is conducting rehabilitation of the bridge until 27 June, 2025. Work will be conducted during daylight hours, 7am to 5:30pm, Monday through Friday, and will include the use of barges, work boats, turbidity curtains, and access piers. (See AmRiv_SiltCurtain_BargeLocation.pdf in the enclosure section.). During the workday, barges can be moved for the safety of navigation with one hour notice to the contractor via VHF-FM CH 16 or by cell at 916-532-8208. Mariners should contact the contractor before transiting the bridge to determine location of turbidity curtains. Barges will be unmanned and moored at their work locations overnight. Each corner of each barge will be lighted at night with steady burning red lights. At least 25 feet of horizontal clearance for navigation will be available at all times. Mariners are requested to transit the area with caution. For further information, contact the Coast Guard Bridge Office at 510-437-3461. Chart 18662 LNM: 23/22

Chart 18654 LNM: 09/23 NORTHERN CALIFORNIA-DELTA & RIVERS-OLD RIVER-BRIDGE CA ROUTE 4 BRIDGE- Critical bridge rehabilitation is taking place 7:00am to 3:30pm Monday through Friday through 30 November, 2023. The swing span WILL NOT open for the passage of vessels. In the closed position, the bridge provides 12' vertical clearance above mean high water. Vessels

able to transit the bridge while closed can continue to do so at any time. For conditions at the work site, mariners can contact the contractor at 209-513-7309 or 415-375-5549; or Caltrans at 209-470-8835 or 209-465-0935. For further information, contact the Coast Guard Bridge Office at

NORTHERN CALIFORNIA-DELTA & RIVERS-PETALUMA RIVER-BRIDGE HIGHWAY 37 BRIDGE-The upstream northwest fender on the bridge has been damaged and does not offer adequate protection for vessels or the bridge. The damaged fender encroaches 20-30 feet into the navigation channel. It is unknown if there is further encroachment beneath the waterline. The red light on the upstream portion of the fender and the axis light is extinguished. Estimated time of repair is unknown at this time. Mariners are urged to use caution when transiting the bridge. For a depiction of the damage and exact location, see HWY37FenderDamage.pdf in the enclosure section of this notice. For further information contact the Coast Guard Bridge Office at 510-437-3516. LNM: 26/23

NORTHERN CALIFORNIA-DELTA & RIVERS-PETALUMA RIVER-BRIDGE BLACK POINT RAILROAD BRIDGE- The upstream northeast side fenders are damaged and may not offer adequate protection for the bridge or vessels. Mariners are urged to exercise caution when transiting through the bridge. Estimated time of repairs is unknown. For comments, contact the Coast Guard Bridge Office at (510) 437-3461.

PAINTERSVILLE and ISLETON DRAWBRIDGES-Caltrans will be replacing the primary bridge controls at both bridges. This work will require a temporary change in the operating schedules of the bridges. Therefore from 7 am on 01 Nov, 2023 to 7 am on 30 Jun, 2024, each bridge will open on signal if at least 4 hours notice is given to the bridge tender at the Rio Vista bridge across the Sacramento River and each bridge will be conducting single leaf operations. During single leaf operations, the Isleton bridge, when open, will provide ~83 feet of horizontal clearance from the end of the closed leaf to the tip of the open leaf; the Paintersville bridge, when open, will provide ~77 feet of horizontal clearance from the end of the closed leaf to the tip of the open leaf. Comments concerning this proposed temporary schedule change and reduction in horizontal clearance can be made to the Coast Guard at D11-SG-M-DPW-Bridges@uscg.mil through September 27, 2023.

REPLACEMENT BUTTE CITY BRIDGE- Replacement bridge construction continues Monday through Friday during daylight hours until 01 November, 2025. Installation of a temporary trestle has begun. Once trestle is in place, falsework will be installed. A temporary navigation span during construction will be just west of the existing bridge's pivot pier, 435 feet west of new bridge abutment, and is lighting at night with a green center channel light on the upriver and downriver portion of the trestle. Red lights will mark low steel of the remaining spans of the trestle. A buoy line will be installed, pending Coast Guard approval, to guide vessels through the bridge construction area (see ButteConstructionLighting-BuoyLine.pdf enclosure at the end of this notice). The temporary navigation span will provide at least 32 feet of horizontal clearance and 14 feet of vertical clearance from ordinary high water to low steel of the temporary trestle. For on-scene conditions contact Golden State Bridge, Inc, at 415-720-6577 or 925-260-0403 or Caltrans at 530-941-8272 or 530-682-3931. For further information contact the Coast Guard Bridge Office at 510-437-3461.

LNM: 42/22

NORTHERN CALIFORNIA-ALCATRAZ ISLAND-MARINE CONSTRUCTION

Charts: 18661 18664 NORTHERN CALIFORNIA-DELTA & RIVERS-AMERICAN RIVER-BRIDGE

NORTHERN CALIFORNIA-DELTA & RIVERS-NAPA RIVER-BRIDGE

Chart 18654

Chart 18654

NORTHERN CALIFORNIA-DELTA & RIVERS-SACRAMENTO RIVER-BRIDGE

Charts: 18661 18662

NORTHERN CALIFORNIA-DELTA & RIVERS-SACRAMENTO RIVER-BRIDGE

510-437-3461. Chart 18661

Chart 18653

HIGHWAY 37 BRIDGE-The northwest fender in the main navigation span of the bridge is damaged and may not offer adequate protection for vessels passing through the bridge. For further information, contact the Coast Guard Bridge Office at 510-437-3516.

LNM: 50/22

LNM: 13/23

LNM: 28/23

LNM: 37/23

RIO VISTA BRIDGE-The upriver and downriver green center channel lights on the lift span are not operational. The center span channel lights show red in all positions, even when the span is in the fully open-to-navigation position. The bridgetender will be able to inform any vessel requesting an opening when the lift span is fully open. Estimated time of repair is unknown. For further information contact the Coast Guard Bridge Office at 510-437-3516.

NORTHERN CALIFORNIA-DELTA & RIVERS-SACRAMENTO RIVER-BRIDGE RIO VISTA BRIDGE-The primary bridge controls have been replaced. To commission the newly replaced controls, the following temporary change to the operating schedule has been granted. From 6am on 28 Aug, 2023 until 6pm on 30 Jan, 2024, the lift span of the bridge will open on signal if at least a 4-hour notification is given to the drawtender at 707-374-2134. For further information contact the Coast Guard Bridge Office at 510-437-3516.

TOWER DRAWBRIDGE- The drawspan will be secured in the closed-to-navigation position for a community event from 10 a.m. to Midnight on 10 September, 2023. The bridge provides 30' vertical clearance above mean high water when closed. Vessels that can transit the bridge in the closed position may continue to do so at any time. For more details or comments, contact the Coast Guard Bridge Office at 510-437-3515.

CROWS LANDING ROAD BRIDGE- Replacement of the bridge is ongoing. Work is being conducted Monday through Friday 6:00am to 4:00pm until 30 December, 2023. A temporary bridge, with a removable span, is installed to facilitate construction. With the span removed, the temporary bridge will provide, at a minimum, 15 feet of horizontal clearance. The span will be removed after normal working hours. Temporary falsework has also been installed. The temporary falsework's navigation span will provide 16 feet of vertical clearance at Ordinary High Water when the temporary bridge's removable span is removed. Upriver and downriver red channel margin lights and green center channel lights will mark the temporary navigation span at night. To view the temporary navigation span and lighting, see the TemporaryBridge_FalseworkLighting.pdf enclosure at the end of this notice. Mariners are requested to use extreme caution when transiting the work site. For conditions at the project site mariners can contact the contractor at 916-869-8210 or 559-593-5182. For further information contact the Coast Guard Bridge Office at 510-437-3461.

ZUCKERMAN BROTHERS BRIDGE-The retractable span of the bridge is secured in the closed-to-navigation position due to mechanical and electrical issues. When closed the bridge provides 16 feet of vertical clearance at mean high water. Vessels able to transit the bridge while closed can continue to do so at any time. Estimated time of repair, unknown. For further information contact the Coast Guard Bridge Office at 510-467-3516. Chart 18661

SAILDRONE, INC. is conducting oceanographic research with Uncrewed Surface Vehicles (USVs) in the vicinity of Southeast Farallon Island approximately 1nm to 5nm from shore starting 1 September, 2023 until 30 September, 2023. SAILDRONE EXPLORERS are 23 feet in length, 16 ft tall, orange in color, have a white all around light on top of the wing and are marked "SAILDRONE". Saildrone vehicles are uncrewed, wind and solar powered, and will have limited maneuverability during survey operations. Mariners are requested to remain greater than 500 meters away from the research equipment and to transit the area with caution. For more details or comments contact Saildrone at 510-722-6070 or missioncontrol@saildrone.com.

SoFar Ocean Technologies will be testing a oceanographic buoy system a few miles offshore South Ocean Beach at 37-43-29N 122-33-12W, 37-43-58N 122-33-10W, 37-49-44N 122-33-09W, 37-43-46N 122-32-54W, 37-43-54N 122-32-52W until 15 December, 2023. A 19 Foot C-Dory (CF3571SX) will deploy a yellow buoy FI Y 2.5s to test an oceanographic buoy system. The C-Dory will be monitoring VHF-FM Chan. 16. Mariners are requested to transit the area with caution. For more details or comments contact Colin Browser at 206-972-7830.

The submerged wreck in position 40-43-54N 124-13-09W no longer has masts visible, and is entirely submerged. The U.S. Coast Guard will permanently disestablish the temporary wreck buoy in position 40-43-55.32N, 124-13-09.69W on or around 4 October, 2023. Direct any questions or concerns to LTJG Samantha Hu at Samantha.G.Koval@uscg.mil or 206-827-3518. Chart 18622

The Coast Guard received a report of a submerged 100' towing vessel on the Little Connection Slough at 38-03-29N 121-30-02W and is in approximately 10ft of water and partially visible above the waterline. Mariners are requested to transit the area with caution. For more details or comments contact USCG Sector San Francisco Waterways at 415-399-7443 or SFWaterways@uscg.mil Chart 18661

DRS Marine, INC. will be anchoring barges in the mud flats of the Mare Island Straits. Construction will consist of maintenance on the PG&E towers at 38-05-04N 122-14-53W and 38-05-06N 122-15-16W from 29 August, 2023 until 31 October, 2023. Mariners are requested to transit the area with caution. For more details or comments contact Richard Williams at 707-648-3483.

Chart 18655

NORTHERN CALIFORNIA-DELTA & RIVERS-SAN JOAQUIN RIVER-BRIDGE

NORTHERN CALIFORNIA-DELTA & RIVERS-SACRAMENTO RIVER-BRIDGE

NORTHERN CALIFORNIA-DELTA & RIVERS-TURNER CUT-BRIDGE

NORTHERN CALIFORNIA-FARALLON ISLAND -SURVEY OPERATIONS

NORTHERN CALIFORNIA-GOLF OF THE FARALLONES -BUOY DEPLOYMENT

NORTHERN CALIFORNIA-HOOKTON CHANNEL-SUBMERGED WRECK

NORTHERN CALIFORNIA-LITTLE CONNECTION SLOUGH-SUBMERGED VESSEL

NORTHERN CALIFORNIA-MARE ISLAND STRAITS-MARINE CONSTRUCTION

NORTHERN CALIFORNIA-OAKLAND INNER HARBOR-BRIDGE

LNM: 49/22

LNM: 33/23

INM: 34/23

LNM: 36/22

INM: 25/23

LNM: 36/23

LNM: 26/23

LNM: 37/23

LNM: 37/23

LNM: 35/23

NORTHERN CALIFORNIA-DELTA & RIVERS-SACRAMENTO RIVER-BRIDGE

Chart 18662

Chart 18661

Chart 18661

Chart 18640

Chart 18649

FRUITVALE AVE RAIL BRIDGE-The lift span of the rail bridge is kept in the partially opened position providing 80 feet of vertical clearance at mean high water. The lift span has been repaired and can be raised to its fully upon position upon request from the Fruitvale Highway bridge operator. When the lift span of the railroad bridge is in the partially open position and the bascule span of the adjacent highway bridge is in the closed position, the lift span will show two red 180-degree center span lights on the upstream and downstream lower edge of the span. When the bascule span of the highway bridge is in the fully opened position, the lift span of the railroad bridge will show two 360-degree green lights, providing a range for the centerline of the channel between both highway and railroad bridges. For further information contact the Coast Guard Bridge Office at 510-437-3516.

NORTHERN CALIFORNIA-OAKLAND-DREDGING The Dutra Group will be conducting dredging operations at the Port of Oakland Berths 22-26, 30, 32-33, 35, 37, 55-63, 67-68 from 15 August, 2023 until 30 November, 2023. DB 24, DB BEAVER, tow tugs HEIDI BRUSCO, BECKY T, and PHYLLIS T will be monitoring VHF-FM Chan. 13, 14, and 80. Mariners are requested to transit the area with caution. For more details or comments contact Dennis Salyers at 415-497-5289. Chart 18650

Manson Construction Co. will be conducting dredge operations in the Oakland Inner and Outer Harbor at 37-48-15N 122-20-43W on 7 August, 2023 until 1 January, 2024. Operations will be conducted 24 hours a day, 7 days a week. Dredge DB NJORD, Tugboat PETER M, Tugboat JEFFERY M, Survey Boat WAHOO will be conducting operations and monitoring VHF-FM Chan. 13 & 16. Dredged materials will be disposed of at Montezuma upland disposal site. Mariners are requested to transit the area with caution. For more details or comments contact Alex Kolessar at 510-437-5836. Chart 18649 LNM: 29/23

Reef Check Foundation have deployed underwater equipment offshore Monterey Bay, CA within the following coordinates: 36-36-17N 121-52-46W

36-36-14N 121-52-46W All equipment will be established until 24 Mar 24. Mariners are requested to transit the area with caution and avoid anchoring within the coordinates listed above. For more details or comments contact Dan Abbot at 510-684-7835. Chart 18685

NORTHERN CALIFORNIA-OFFSHORE MOSS LANDING-SCIENTIFIC OPERATIONS The Monterey Bay Aquarium Research Institute (MBARI) will be conducting 24hrs a day autonomous, unmanned maritime vehicle operations of two Liquid Robotics, Inc. Wavegliders (www.liquidr.com), from 09 January, 2023 until 31 December, 2023. (MBARI) will deploy the vehicles in the vicinity of Moss Landing. Operations will be between 36-18-00N 122-58-59W and 37-12-00N 122-58-59W. Wave Glider carries no fuel, lubricants, or hydrocarbons, is wave powered, remotely attended from MBARI moving at speeds of 1kt, and designed to give way or part if encountered by a vessel. It is approximately 8ft by 2ft (surfboard size), yellow/copper in color, with a contact plaque and mast extending 3ft above the water surface supporting a flag. Mariners are requested to transit the area with caution. For more details or comments contact MBARI at 831-775-1700, waveglider@listserver.mbari.org, or Liquid Robotics 24/7 WGOC Operations at 888-574-4574, 1-408-636-4205. Charts: 18680 18685

NORTHERN CALIFORNIA-OFFSHORE PT MONTARA-SUVERY OPERATIONS SAILDRONE, INC. in collaboration with NOAA's National Data Buoy Center (NDBC), is conducting surveys at 37-21-21N 122-52-51W with an Uncrewed Surface Vehicle (USV), called a "SAILDRONE EXPLORER". This vehicle will remain on station from 31 August, 2023 util 31 August, 2024. Saildrone vehicles are 23 feet in length, orange in color, have a white all around light on top of the wing and are marked "SAILDRONE". The vehicle will have limited maneuverability during survey operations. Mariners are requested to remain greater than 500 meters away from the research equipment and to transit the area with caution. For more details or comments contact Saildrone at 510-722-6070 or missioncontrol@saildrone.com.

The Coast Guard has received a report of downed powerlines in Old River from Mandeville Island to Webb Tract. The downed powerlines have been cut by PG&E and remain laying on the bottom of Old River. Mariners are recommended to avoid anchoring in the area and transit the area with caution. For details or comments contact Coast Guard Sector San Francisco Waterways at 510-612-9729.

Environmental Science Associates has deployed a private aid approximately 0.85 miles offshore of the Pacifica Municipal Pier at 37-37-5N 122-30-37W for the collection of wave and water level information from 7 September, 2023 to 8 August, 2024. A 23' North River dory boat will be monitoring VHF-FM Chan. 16. For more information or comments contact, Damien Kunz at 805-252-9895. Chart 18680

The Dutra Group will be conducting dredging operations at the Pittsburg Marina from 18 September, 2023 until 30 November, 2023 from 6:00am to 9:00pm Monday through Saturday. Tow tug SARAH REED, tender tug SEA W and 3 split hull scows will be monitoring VHF-FM Chan. 13, 14, 80, 81 and 82. Mariners are requested to transit the area with caution. For more details or comments contact Dennis Salyers at 515-497-5289. Chart 18656 LNM: 37/23

Shimmick Construction will be conducting marine construction of the cellular floodwall between the Smith Canal and the Stockton Deep-Water Shipping Channel of the San Joaquin River in the vicinity of the Port of Stockton until 30 November, 2023. Operations will include dredging, pile

LNM: 25/23

LNM: 30/23

LNM: 12/21

LNM: 02/23

LNM: 36/23

LNM: 01/23

LNM: 37/23

NORTHERN CALIFORNIA-OAKLAND INNER HARBOR-BRIDGE

NORTHERN CALIFORNIA-OAKLAND-DREDGING OPERATIONS

NORTHERN CALIFORNIA-OFFSHORE MONTEREY BAY-UNDERWATER OPERATIONS

36-36-18N 121-52-49W 36-36-15N 121-52-50W

Chart 18649

Charts: 18680 18700

Chart 18661

NORTHERN CALIFORNIA-OLD RIVER-HAZARD TO NAVIGATION

NORTHERN CALIFORNIA-PACIFICA-BUOY DEPLOYMENT

NORTHERN CALIFORNIA-PITTSBURG MARINA-DREDGING OPERATIONS

NORTHERN CALIFORNIA-PORT OF STOCKTON-MARINE CONSTRUCTION

Chart 18649

Chart 18662

driving, and backfilling operations. Nine (9) vessels will be involved during the construction window consisting of 1 derrick barge RINGER #2, 1 Flexifioat crane barge (G7718),194 Tug, barge CMC 35, barge ST. NICHOLAS, and 4 skiff boats for personnel. All vessels will be monitoring VHF-FM Chan. 14. Mariners are requested to transit the area with caution. For more details or comments contact Grant Rose at 559-706-8159. Chart 18663

Fixed private aids to navigation located in the Strawberry Channel are below water line during high tides. Aids to include Richardson Bay Strawberry Point Daybeacon 4, 5, 10, 12, 14, and 16. Mariners are requested to transit the area with caution. For more comments or information contact USCG District Eleven Private Aids to Navigation Manager, Mike Salsman at 571-607-9967.

The Dutra Group will be conducting dredging operations at the Chevron Long Wharf Berths 1, 2, 3, 4, 5, 7, A and Barge way (B-1 and B-2) at 37-55-19N 122-24-40W from 10 August, 2023 until 30 December, 2023. DB 24, DB BEAVER, tow tugs HEIDI L., BECKY T, and PHYLLIS T. All vessels will be monitoring VHF-FM Chan. 13, 14, and 80A. Mariners are requested to transit the area with caution. For more details or comments contact Dennis Salvers at 415-497-5289.

The Dutra Group will be conducting dredging operations at Richmond Inner Harbor Channels at position 37-54-13N 122-21-45W from 1 July, 2023 until 30 November, 2023. DB 24, DB BEAVER, disposal tugs HEIDI L BRUSCO, ARTHER BRUSCO, tender tug BECKY T, PHYLLIS T along with four split hull scows will conduct operations. All vessels will be monitoring VHF-FM Chan. 13, 14, and 80. All dredged material will be disposed of at SF-Deep Ocean Disposal Site or Montezuma Wetlands Restoration Project. Mariners are requested to transit the area with caution. For more details or comments contact Dennis Salyers at 415-497-5289. Chart 18680

NORTHERN CALIFORNIA-SACRAMENTO RIVER-BARGE OPERATIONS Longitude 123, Inc. is conducting underwater operations, including commercial diving, in the Sacramento River near Meridian, California from 1-30 September, near position 39-8-50.36N 121-55-2.99W. A derrick barge with a crane will be moored using spuds and two backup anchors. If divers are in the water, Code Alpha and Diver Down flags will be displayed on the barge. All project vessels will monitor VHF-FM CHAN. 16. All mariners are requested to transit the area with caution and all vessels approaching the moored work vessels must receive radio permission from the diving supervisor on the derrick barge before passing within 500 feet of the barge. For questions or comments contact Scot Anderson at 805-796-1235. Chart 18007

NORTHERN CALIFORNIA-SACRAMENTO RIVER-MARINE OPERATIONS The Dutra Group will be conducting marine operations along the north side of the Sacramento River at various sites on Grand Island and transiting from the San Rafael Rock Quarry from 15 September, 2023 until 15 October, 2023 during daylight hours but outside of the construction area may continue at all areas. The crane barge will be spudded in with flashers on all corners along with all other marine equipment. The crane Barge (50'x 150') equipped with a 390 long reach excavator along with a tugboat will be monitoring VHF-FM Chan. 9, 16 & 68A. Mariners are requested to transit the area with caution. For more details or comments contact Lucas Walker at 707-378-3822.

Overhead power cables upstream of Sacramento River at 38-03-54N 121-47-09W have a reported reduced vertical clearance to 119.5'.

Gregg Drilling and Testing will be conducting Overwater Geotechnical Investigations on the Sacramento River at 38-23-43N 121-30-44W, the San Joaquin River to Mokelumne River between 38-12-48N 121-29-43W and 37-54-20N 121-29-57W. R/V QUIN DELTA will be conducting the operations and monitoring VHF-FM Chan. 13, 14 and 16. Mariners are requested to transit the area with caution. For more details or comments contact Captain Tim O'Donnell at 949-254-5190 or at BEARatSEA@gmail.com. Charts: 18010 18661 18680

GOLDEN GATE BRIDGE-Four 54' temporary under deck platforms; two, 75' and 425' north of the south tower, and two, 275' and 2,100' south of the north tower have been installed at the bridge. Temporary platforms reduce vertical clearance at the bridge by no more than 14'. The bridge's maintenance travelers are in use during the project and will remain outboard of the furthest north and furthest south temporary platforms. The temporary platforms and maintenance travelers are lighted at night with all-round red lights (see PlatformLighting_GG_Bridge_25May23.pdf at the end of this notice). For navigational safety the maintenance travelers can be moved by contacting the Golden Gate Bridge at 415-923-2220. Work is being conducted Monday through Saturday, 0700-1700 and 2100-0500. For conditions at the bridge, mariners can contact the contractor at 415-716-0384. For more details or comments contact the Coast Guard Bridge Office at 510-437-3516.

SAN MATEO-HAYWARD BRIDGE-Work continues on the causeway portion of the bridge, east of pier 38, 0700 to 1530, Monday through Friday, unitl 28 Dec, 2023. Various size barges will be used during the project, the largest being a 100' X 20' flexifloat barge. During the work day, barges will either be spudded down or tied to the bridge piers, no anchors or anchor line will be utilized. After regular working hours the unmanned barge will be left on-site. For the safety of navigation, the barges can be moved with one-hour advance notice. For conditions at the bridge mariners can contact Golden State Bridge, Inc., on VHF-FM Marine Radio Channels 13, 14, and 16 or by cell phone at 707-246-0725, 925-260-2104, or 925-382-7288. For more details or comments contact the Coast Guard Bridge Office at 510-437-3515.

LNM: 20/22

NORTHERN CALIFORNIA-RICHARDSON BAY-HAZARD TO NAVIGATION

NORTHERN CALIFORNIA-RICHMOND-DREDGING

NORTHERN CALIFORNIA-RICHMOND-DREDGING

NORTHERN CALIFORNIA-SACRAMENTO RIVER-REDUCED VERTICAL CLEARANCE

NORTHERN CALIFORNIA-SACRAMENTO RIVER-SAN JOAQUIN RIVER-GEOTECHNICAL DRILL TESTING

NORTHERN CALIFORNIA-SAN FRANCISCO BAY-BRIDGE

INM: 36/23

LNM: 36/23

LNM: 30/23

LNM: 26/23

LNM: 37/23

LNM: 37/23

LNM: 22/16

LNM: 36/22

LNM: 22/23

NORTHERN CALIFORNIA-PORT OF STOCKTON-MARINE CONSTRUCTION

Chart 18653

Chart 18653

NORTHERN CALIFORNIA-SAN FRANCISCO BAY-BRIDGE

RICHMOND-SAN RAFAEL BRIDGE-Concrete/steel repairs and cleaning of the bridge continues. Work is being conducted Monday through Friday, 0500 to 1700, until 30 November, 2023. Temporary underdeck platforms have been installed from the western shore to pier 33 and between piers

NORTHERN CALIFORNIA-SAN FRANCISCO BAY-BRIDGE SAN MATEO-HAYWARD BRIDGE-The painting of the steel towers continues. Work is being conducted Monday through Friday, 7am to 12am until

project contact the Coast Guard Bridge Office at 510-437-3515.

Deteriorating concrete pilings above and below the waterline are present in the vicinity of the the south edge of Southampton Shoal Light (LLNR

NORTHERN CALIFORNIA-SAN FRANCISCO BAY-GEOPHYSICAL SURVEY

A bathymetric survey utilizing a pole mounted SEASWATH eco sounder aboard S/V PARKE SNAVELY a 36 ft. aluminum catamaran. The pole-mounted instrument is positioned just below the vessel's hull and will be surveying in the shallows in approximately 1.5m- 3m of water depth. Mariners are

37-36-23N 122-10-51W 37-34-37N 122-10-18W 37-35-20N 122-10-50W 37-35-21N 122-10-50W 37-35-23N 122-10-27W 37-35-26N 122-09-39W 37-35-30N 122-08-59W

Chart 18650

These stations will remain until February 2024 and have a white flashing light. Mariners are requested to transit the area with caution. For further details or comments contact Tim Elfers at 831-460-7479.

SAILDRONE, INC. is conducting oceanographic survey operations and will operate Unmanned Surface Vehicles called Saildrone Explorers and Saildrone Voyagers until 30 September, 2023. The operations will be conducted 0.8 nm South of General Anchorage 9 in San Francisco Bay and bounded by the following coordinates:

Area 1: 37-44.41N 122-18.26W 37-44.01N 122-17.24W 37-43.23N 122-18.10W 37-44.09N 122-19.03W Area 2: 37-42.16N 122-18.28W 37-42.43N 122-17.09W 37-41.31N 123-16.26W 37-41.02N 123-17.46W

The Saildrone Explorer is 23 feet long, 16 feet tall, painted orange with a white all- around light on top and marked SAILDRONE. The Saildrone Voyager is 33 feet long, 21 feet tall and painted orange or gray with a tri-color light on top. Saildrones will broadcast AIS and travel at a speed up to 5 knots. Mariners are requested to transit the area with caution. For more details or comments contact Saildrone mission control at missioncontrol@saildrone.com or 510-722-6070.

Chart 18649

NORTHERN CALIFORNIA-SAN JOAQUIN RIVER-CONSTRUCTION

The City of Stockton will be conducting construction operations on the San Joaquin River to rehabilitate an existing outfall pipe from 5 July, 2023

LNM: 21/23

INM: 46/22

LNM: 23/15

LNM: 33/23

LNM: 10/23

NORTHERN CALIFORNIA-SAN FRANCISCO BAY-BRIDGE

contractor at 407-489-5386, 303-579-1383, or 910-279-3365. For further information contact the Coast Guard Bridge Office at 510-437-3515.

5480). Mariners are requested to transit the area with caution. For more details or comments contact LT Miranda Brumbaugh at 510-437-2978 or

NORTHERN CALIFORNIA-SAN FRANCISCO BAY-DETERIORATING CONCRETE PILINGS

USGS Pacific Coastal and Marine Geology Science Center (PCMSC) is conducting geophysical surveys in the vicinity of South San Francisco Bay from 25 October, 2023 until 26 October, 2023. Operations will be bounded by the following coordinates:

37-36-18N 122-10-48W 37-36-17N 122-09-40W

Miranda.E.Brumbaugh@uscg.mil.

37-34-43N 122-10-40W 37-34-44N 122-10-07W

Chart 18649

Chart 18653

requested to transit the area with caution. For more details or comments contact Tim Elfers at 831-460-7479. Charts: 18640 18649 LNM: 33/23

43-46 reducing vertical clearance in each span by three feet. The upstream and downstream lower edge of each temporary platform is lighted at night with steady burning red lights (see R-SR_Bridge_Temp_Platform_Lighting.pdf at the end of this notice.) Two 160' X 50' barges and one 110' X 32' barge are being used to assist in the installation of the platforms and for the blasting and painting. One barge has been secured to pier 8 and will be left on-scene, overnight, unmanned. The outboard corners of the barge at pier 8 is lighted at night with steady red lights. Barge "37" and barge "32" can be contacted on VHF-FM Ch. 16, 13 and 14. At no time will the work impede the east or west navigation spans or their auxiliary spans. For conditions at the bridge, mariners can contact the contractor at 860-904-8787 or 443-847-6286. For further information concerning this

June 2024. Temporary worker platforms will be installed around the base of piers 2 to 11 and 28-37, reducing horizontal clearance in each of those spans by 6 feet. Temporary underdeck work platforms will be installed in spans 12-18 and 21-27, reducing the vertical clearance by three feet. Tarpaulins will be used as containment around all pier columns. An Andersen under-bridge below-deck worker access vehicle will be used during the installation of the temporary containment and temporary platforms. At no time will in-water work be conducted in the main navigation span between piers 19-20, and mariners should this span at all times during this project. For conditions at the bridge, mariners can contact the

NORTHERN CALIFORNIA-SAN FRANCISCO BAY-METORLOGICAL MONITORING PLATFORM DEPLOYMENT U.S. Geological Survey has deployed 7 shallow water platforms south of the San Mateo Bridge in the following positions:

NORTHERN CALIFORNIA-SAN FRANCISCO BAY-SURVEY OPERATIONS

through 31 October, 2023 at 37-56-06N 121-19-46W. Activities will include vegetation removal, temporary coffer dam installation and removal, excavation and removal of existing structures, installation of a new 60-inch outfall pipe, and placement of rip rap. Mariners are requested to transit the area with caution. For more details or comments contact Joseph Anderson at 916-899-1833. Chart 18661 LNM: 25/23

BAY FARM ISLAND HIGHWAY AND PEDESTRIAN BRIDGES-The pier protection system at the bridges have deteriorated and may not offer adequate protection for the bridges as well as vessels transiting the bridge. Mariners are urged to transit both bridges with caution. The bridge owner is in the process of designing a replacement pier protection system. For more details or comments contact the Coast Guard Bridge Office at 510-437-3514.

LAUREL STREET BRIDGE- Work will resume for the installation of a new water conveyance pipeline. To conduct the work, a bucket truck on the bridge deck will be utilized to suspend a mobile platform from the side of the bridge, vertical clearance will be reduced by 6-feet. Work will take place Monday through Friday, 7:00am to 4:30pm, from 01 September, 2023 through 12 November, 2023. There will be no in-water work or equipment used during this project. Mariners are urged to use caution while transiting the bridge. For further information contact the Coast Guard Bridge Office at 510-437-3515.

NORTHERN CALIFORNIA-SAN PABLO BAY-BUOY DEPLOYMENT US Army Corp of Engineers have deployed 3 meteorological recording stations in the San Pablo Bay area in the following coordinates: 38-04-32N 122-20-41W

Dixon Marine Services INC. will conduct dredge operations in Bel Marin Key North Lagoon from 10 August, 2023 until 10 October, 2023 at 38-04-55N 122-30-49W. The Hydraulic Dredge JOHN DEVIN will be monitoring VHF-FM Chan. 68. Mariners are requested to transit the area with caution. For more details or comments contact Nathan Mason at 831-566-2252 or Mark Sutton at 415-669-7369.

The Dutra Group will be conducting dredging operations of the Phillips 66 Marine Terminal in Rodeo, CA at 38-03-22N 122-15-49W from 15 August, 2023 until 30 November, 2023. DB 24, DB BEAVER, Tug HEIDI L BRUSCO or LASSEN, tender tug BECKY T along with PHYLLIS T will be monitoring VHF-FM Chan. 13, 14, and 80. All dredged materials will be disposed of at Montezuma Wetland (MWRP) and SF-9 disposal sites. Mariners are requested to transit the area with caution. For more details or comments contact Dennis Salyers at 415-497-5289.

The Dutra Group will be conducting marine construction to the Phillips 66 San Francisco Refinery located West of the Carquinez Bridge from 03 January, 2023 until 31 December, 2023, during daylight hours. Construction will be bounded by the following coordinates:

Crane barge 1, along with a work boat, will be conducting operations and monitoring VHF-FM Chan. 9, 16, and 77. Mariners are requested to transit the area with caution. For more details or comments contact Nicholas Dino at 707-389-0505.

Salt River Construction Corporation is conducting dredging operations in the San Rafael Canal at the Marina Vista Improvement Club at position 37-58-17N 122-29-43W from 19 June, 2023 through 30 November, 2023. The self-contained Dredge/dump barges No. 1 and No. 2 and the TB P CAY and TB SPRINGER will be monitoring VHF channels 13, 14, and 78. Mariners are requested to transit the area with caution. For more details or comments contact Rick Moseley at 415-435-1024.

NORTHERN CALIFORNIA-SAN RAFAEL CREEK- DREDGING OPERATIONS Salt River Construction Corporation will be conducting dredging operations in the San Rafael Creek at the Newport Boating Association Homeowners at 37-58-08N 122-30-00W from 29 August, 2023 until 30 November, 2023. The self-contained dredge/dump barges No. 1 and No. 2, Tugboat "P CAY" and the Tugboat "SPRINGER" will be monitoring VHF-FM CHAN. 13, 14, & 78. There will be no temporary mooring piles or anchor balls placed by Salt River Construction outside the channel entrance of the Newport Boating Association Homeowners or the San Rafael Creek. Mariners are requested to transit the area with caution. For more details or information, contact Rick Moseley at 415-435-1024.

NORTHERN CALIFORNIA-SAN RAFAEL CREEK- DREDGING OPERATIONS Salt River Construction Corporation will be conducting dredging operations in the San Rafael Creek at the Lowrie Yacht Harbor at 37-58-00N 122-30-27W from 28 August, 2023 until 30 November, 2023. The self-contained dredge/dump barges No. 1 and No. 2, Tugboat "P CAY" and the Tugboat "SPRINGER" will be monitoring VHF-FM CHAN. 13, 14, & 78. There will be no temporary mooring piles or anchor balls placed by Salt River Construction outside the channel entrance of the Lowrie Yacht Harbor or the San Rafael Creek. Mariners are requested to transit the area with

LNM: 31/22

LNM: 35/23

LNM: 31/23

LNM: 34/23

LNM: 33/23

LNM: 51/22

LNM: 25/23

LNM: 34/23

NORTHERN CALIFORNIA-SAN JOAQUIN RIVER-CONSTRUCTION

NORTHERN CALIFORNIA-SAN LEANDRO BAY-BRIDGE

NORTHERN CALIFORNIA-SAN LORENZO RIVER-BRIDGE

38-01-51N 122-18-43W 37-52-39N 122-20-22W

For more details or comments contact Justin Yee at 415-503-6788.

NORTHERN CALIFORNIA-SAN PABLO BAY-DREDGE OPERATIONS

NORTHERN CALIFORNIA-SAN PABLO BAY-RODEO-DREDGE OPERATIONS

NORTHERN CALIFORNIA-SAN PABLO BAY-TORMEY-MARINE CONSTRUCTION

Charts: 18654 18655

Chart 18653

38-03-22N 122-15-52W 38-03-25N 122-15-33W

Chart 18649

Chart 18685

Chart 18654

Chart 18654

Chart 18655

38-03-06N 122-15-34W 38-03-06N 122-15-39W

NORTHERN CALIFORNIA-SAN RAFAEL CANAL-DREDGING OPERATIONS

Chart 18653

NORTHERN CALIFORNIA-SAN RAFAEL CREEK- DREDGING OPERATIONS caution. For more details or information, contact Rick Moseley at 415-435-1024. Chart 18653

NORTHERN CALIFORNIA-SANTA CRUZ-MONTEREY BAY-GEOPHYSICAL SURVEY USGS Pacific Coastal and Marine Geology Science Center (PCMSC) is conducting geophysical surveys from the Santa Cruz Wharf to Monterey Bay starting 9 September, 2023 until 22 September, 2023. A bathymetric survey utilizing a personal watercraft will be used to conduct operations. Mariners are requested to transit the area with caution. For more details or comments contact Tim Elfers at 831-460-7479.

LNM: 33/23

LNM: 27/23

LNM: 25/23

LNM: 35/23

LNM: 37/23

LNM: 33/23

Chart 18685 LNM: 35/23 NORTHERN CALIFORNIA-STOCKTON DEEP WATER SHIP CHANNEL-DREDGE OPERATIONS

Ross Island Sand & Gravel Co. is conducting dredge operations in the Stockton Deep Water Ship Channel 24 hours a day, 7 days a week until 15 October, 2023. Dredge 8 will be dredging in the navigation channel in the vicinity of the Port of Stockton East and West Complexes, starting at River Mile 40.6 at 37-57-09N 121-19-18W to River Mile 32.5 at 37-59-58N 121-27-01W. A submerged dredge pipe will come ashore at 37-56-47N 121-20-29W, 37-58-21N 121-22-33W, and 37-59-40N 121-25-03W. The dredge crew will be monitoring VHF-FM Chan. 13, 16 and 79. Mariners are requested to transit the area with caution. For more details or comments contact Rod Oliva at 503-349-7436. Chart 18663 LNM: 37/23

The Dutra Group will be conducting dredging operations at the Port of Stockton at position 37-57-05N 121-19-55W from 7 July, 2023 until 30 September, 2023. DB 24, tow tugs HEIDI BRUSCO, BECKY T, and PHYLLIS T. All vessels will be monitoring VHF-FM Chan. 13, 14, and 80A. All dredged material will be disposed of by off loader at Roberts Island at 37-58-26N 121-22-49W. Mariners are requested to transit the area with caution. For more details or comments contact Chris Milam at 415-218-6739.

Shoaling has been reported in the Stockton Deep Water Channel in the vicinity of Stockton Channel LT 48. Due to the depth restrictions San Francisco Bar Pilots have reduced the controlling depth to 28.1'. A Virtual AIS (V-AIS) Aid to Navigation has been placed in position 37°57.1N 121°20.2W to help with safe navigation in the area. For more details or comments contact USCG Sector San Francisco Waterways at 510-612-9729 or SFWaterways@uscg.mil.

Camenzind Dredging Inc. will conduct dredge operations in Suisun Bay Channel, Bulls Head Channel, Roe Island Channel and New York Slough starting 30 August, 2023 until 30 November, 2023. DB 24, DB BEAVER, tug HEIDI BRUSCO, tug BECKY T and/or PHYLLIS T will be monitoring VHF-FM Chan. 13, 14, 80 and 81A. All dredged materials will be disposed of at the Montezuma Wetland (MWRP) and SF-16. Mariners are requested to transit the area with caution. For more details or comments contact Chris Milam at 415-218-6739.

Pacific Dredge & Construction will be conducting dredging operations in the Suisun Bay Pier from 25 September, 2023 until 30 November, 2023 at 38-04-39N 122-05-52W. The D/B PDC (180' X 50'), H/B PACIFIC PATRIOT (64' X 26'), Scow "PDC 2001" (200' X 42') and Scow "PDC 2023" (200' X 42') will be in the area and monitoring VHF-FM Chan. 6 and 16. Mariners are requested to transit the area with caution. For more details or comments contact Gary Foster at 805-331-2995.

Manson Construction Co. will be conducting marine construction of the Vallejo Ferry Terminal at 38-06-07N 122 -15-25W from 6:00am to 6:00pm daily starting 06 September, 2023 until 22 September, 2023. DB EINAR and DB NJORD will be monitoring VHF-FM Chan. 16 and 66. All material will be disposed of at the Montezuma disposal site at 38-04-26N 121-51-18W. Mariners are requested to transit the area with caution. For more details or comments contact Eric McMann at 510-774-8396. Chart 18655

The Dutra Group will be conducting construction at Venice Island from 21 March, 2023 until 31 October, 2023 during daylight hours to complete levee rehabilitation. Two crane barges approximately 40'x120' will be anchored along North Mokelumne River between Tyler Island and Staten Island. TM 20 and two 40'x80' flexi barges secured together along with a work boat and two tugboats will be conducting operations. All vessels will be monitoring VHF-FM Chan. 9, 16, and 68A. Mariners are requested to transit the area with caution. For more details or comments contact Scott Brooks at 707-333-5209. Charts: 18661 18662 LNM: 12/23

University of California Santa Barbara has deployed research Wave Buoy Station CDIP 266 in position 36-50-41N 121-49-28W with characteristics of a flashing yellow light every 5 seconds. Mariners are requested to transit the area with caution. For more details or comments contact University of California Santa Barbara at 858-534-3032 or admin@cdip.ucsd.edu. Chart 18685 LNM: 17/23

US Naval Postgraduate School will be deploying 4 white lit research buoys with characteristics of a flashing yellow light every 2.5 seconds on 19 June, 2023 until 08 December, 2023 in the following positions:

NORTHERN CALIFORNIA-STOCKTON-DREDGING

NORTHERN CALIFORNIA-STOCKTON-SHOALING

NORTHERN CALIFORNIA-SUISUN BAY-DREDGE OPERATIONS

NORTHERN CALIFORNIA-SUISUN BAY-DREDGING OPERATIONS

NORTHERN CALIFORNIA-VALLEJO-MARINE CONSTRUCTION

NOTHERN CALIFORNIA-MONTEREY BAY-BUOY DEPLOYMENT

NOTHERN CALIFORNIA-MONTEREY POINT-BUOY DEPLOYMENT

36-36-28N 121-59-04W 36-36-22N 121-58-25W 36-36-21N 121-58-05W

Charts: 18656 18658

Chart 18663

Chart 18663

NORTHERN CALIFORNIA-VENICE ISLAND-CONSTRUCTION OPERATIONS

Chart 18656

36-37-26N 121-54-21W R/V SANDCRAB will be conducting the operations and monitoring VHF-FM Chan. 16. Mariners are requested to transit the area with caution. For more details or comments contact Dr. Jamie MacMahan at 381-588-8727 or jhmacmah@nps.edu.

SAN DIEGO-OCEANOGRAPHIC SURVEY-OCEAN MONITORING The City of San Diego Marine Biology Lab is conducting year-round ocean monitoring sampling in the vicinity of the South Bay Ocean Outfall and Point Loma Ocean Outfall. The Ocean Monitoring Program conducts trawl sampling, benthic sampling with a double Van Veen sediment grab, vertical CTD casts and horizontal tows with an undulating underwater vehicle, ROV surveys and multiple moorings are deployed in the region below. Ocean sampling will be conducted in an area bound by the following coordinates:

32-40-10N 117-16-55W The M/V OCEANUS and M/V MONITOR III when in the area will monitor VHF-FM Chan. 16. Mariners are requested to transit the area with caution. For more details or comments contact Adriano Feit at 619-758-2377 or 858-882-7055. Charts: 18765 18772

Power Engineering Construction Co. will be performing dredging and pile driving operations from 12 June, 2023 through 15 December, 2023 in the vicinity of Balboa Marina, Newport Beach. Work is being conducted Monday through Friday 7:30am to 6:00pm at 33-36-57N 117-54-19W. Operations will be conducted with a long-reach excavator and an 80'x80'x7' derrick barge. The excavator will be staged on land and extend 20' into the bay. The barge will be spudded down and will not exceed the project limits, about 350' into the bay. All vessels and equipment on site will be monitoring VHF-FM CHAN. 67/16. Mariners are advised to use caution when transiting the area. For further comments or details contact Matt Dill at (510) 610-4633.

SOUTHERN CALIFORNIA - SANTA BARBARA - BUOY DEPLOYMENT Castagnola Tug Services will conduct marine operations to install two buoys (private aids) that will serve to mark the location of the Charles E. Meyers Desalination Plant intake pipeline and intake structures in Santa Barbara, CA from 18-29 September, 2023 during daylight hours. The buoys are white with orange stripes with white flashing light 0.5 seconds every 4 seconds at 34-24-26N 119-40-47W and a yellow with orange diamond and cross top is yellow flashing 1 second every 7 seconds at 34-24-36N 119-40-50N. DANNY C will be used during operations and will monitor VHF-FM Channel 16. Mariners are requested to transit the area with caution. For more details or comments please contact Elijah Davidian at 415-262-2349.

Chart 18725 SOUTHERN CALIFORNIA- ANAHEIM BAY- TEMPORARY BUOYS The U.S. Coast Guard has established temporary Buoys in Anaheim Bay at the following locations. Temp Buoy #9- Fl G 4s Position: 33-43-927N 118-05-981W Temp Buoy #10 Q R

Position: 33-44-077N 118-05-862W Temp Buoy #13 Fl G 4s Position: 33-44-211N 118-05-799W For more details or comments contact LT Miranda Brumbaugh at 510-437-2978 or Miranda.E.Brumbaugh@uscg.mil. Charts: 18746 18749

The Marine BioEnergy Kelp Research Buoy, in position 33-28-07N 118-29-25W, in the vicinity of Catalina Island has been temporarily removed for maintenance. Mariners are requested to tranist the area with caution. For more details or comments, contact Mike Salsman at 510-437-2984. Chart 18757 LNM: 20/23

SOUTHERN CALIFORNIA-CHANNEL ISLANDS HARBOR-BRIDGES CHANNEL ISLANDS BLVD EAST (MANDALAY BAY) & CHANNEL ISLANDS BLVD WEST (EDISON CANAL) BRIDGES-Rehabilitation of the bridges will take place 7 am to 3:30 pm, Monday through Friday, 15 February, 2023 through 31 October, 2023. No in-water work will be conducted at the east bridge. At the west bridge two 5' X 20' X 10' flexi-floats will be employed and will be secured with two 35' spuds. The flexi-floats will reduce horizontal clearance in the channel by no more than 10 feet. 8' X 11'cofferdams will encase the bridge columns at each bent. Only one channel of the west bridge will be impacted at any one time. The ends of the cofferdams and each corner of each flexi-floats will be lighted at night with steady burning red lights (See Channel_Islands_Bridge_Rehab.pdf at the end of this article.) For the safety of navigation, the flexi-floats can be moved with a 30-minute advance notice to the contractor. Mariners are requested to approach the west bridge with caution and avoid the span of the bridge where work is being conducted. For further information contact the Coast Guard Bridge Office at 510-437-3516. Chart 18725

SOUTHERN CALIFORNIA-CHANNEL ISLANDS-UNDERWATER OPERATIONS Terrasond Limited will be conducting underwater ROV (Remotely Operated Vehicle) operations from 14 September, 2023 until 28 September, 2023 in the vicinity of Dockweiler Beach, Los Angeles and out through the Channel Islands to the edge of the continental shelf about 100NM offshore. The

LNM: 43/21

LNM: 24/23

LNM: 22/23

LNM: 36/23

LNM: 29/22

LNM: 06/23

NOTHERN CALIFORNIA-MONTEREY POINT-BUOY DEPLOYMENT

Chart 18685

32-31-54N 117-11-11W 32-32-10N 117-11-57W 32-32-03N 117-12-06W 32-32-33N 117-11-56W 32-40-10N 117-19-22W 32-40-04N 117-19-34W 32-39-37N 117-19-32W 32-39-56N 117-19-39W

Chart 18751

SOUTHERN CALIFORNIA - BALBOA MARINA-MARINE CONSTRUCTION

Temp Buoy #11 FL G 4s

SOUTHERN CALIFORNIA-CATALINA ISLAND-BUOY REMOVAL

Position: 33-43-963N 118-05-818

TO POINT OF ORIGIN.

SOUTHERN CALIFORNIA-CHANNEL ISLANDS-UNDERWATER OPERATIONS M/V SWIFT RESPONDER will be monitoring VHF-FM Chan. 16. Mariners are requested to transit the area with caution. For more details or comments contact Bob Silvers at bob.silvers@terrasond.com. Charts: 18720 18740

SOUTHERN CALIFORNIA-EL SEGUNDO-BUOY REPLACEMENT Chevron has replaced a weather buoy in position 33-54-30N 118-27-09W with a similar yellow buoy with characteristics of a flashing yellow light every 3 seconds. Mariners are requested to transit the area with caution. For more details or comments contact Chevron at 310-615-5735 or cscesmtsmm@chevron.com.

SOUTHERN CALIFORNIA-LONG BEACH -DREDGE OPERATIONS Pacific Dredge & Construction will be conducting dredging operations in the Port of Long Beach Harbor from 18 September, 2023 until 24 September, 2023 at 33-48-08N 118-13-05W. The D/B PDC (180' X 50'), T/B PATRIOT (64' X 26'), H/B CADET (25' X 14') and PDC "2001" will be in the area and monitoring VHF-FM Chan. 6 and 16. Mariners are requested to transit the area with caution. For more details or comments contact Matt MacArthur at 951-541-6941.

SOUTHERN CALIFORNIA-LONG BEACH HARBOR-MARINE CONSTRUCTION Dutra Construction Company is conducting marine construction in the Port of Long Beach, CA at the Carnival Cruise Lines Wharf H, 7 days a week until November, 2023. The crane barge MORTY along with several smaller boats and a material barge will be monitoring VHF-FM CHAN. 13, 16 & 82. Mariners are requested to transit the area with caution. For more details or comments contact Andrew Hunt at 415-837-6640. Chart 18751

PIER 400 BRIDGE MODIFICATION- Construction is taking place Monday through Friday, 6am to 4pm, until 30 Sep, 2023. All in-water equipment and temporary structures will occur within the two existing bridges, and will not impact marine traffic in the area. For conditions at the work site, contact 714-536-9553 or 510-846-0325. For further information contact the Coast Guard Bridge Office at 510-437-3461.

SOUTHERN CALIFORNIA-LOS ANGELES/LONG BEACH HARBOR-BRIDGE VINCENT THOMAS BRIDGE-A 180 ft temporary maintenance platform continues to move west from the east tower. The platform reduces vertical clearance of the bridge by 5.5 ft. It is anticipated the temporary platform will arrive at the east edge of the shipping channel in summer of 2024. The upstream and downstream corners and every 50' along the upstream and downstream side of the platform is lighted at night with steady burning red lights (see V_Thomas_Platform_Lighting1.pdf at the end of this notice). Work will take place during daylight hours, Monday through Friday. For conditions at the bridge mariners can contact 213-479-4138, 213-479-1144 or 310-261-9552. For more details or comments contact the Coast Guard Bridge Office at 510-437-3516.

R. E Staite will be conducting dredging operations and marine construction at the Austal USA facility located in National City, California at 32-39-29N 117-07-07W from 1 April, 2023 until 30 November, 2023. DB Point Loma, DB William F, DB Palomar and RES 180 along with multiple scows a survey boat and various deck barges will conduct operations. All vessels will be monitoring VHF-FM Chan. 16. All dredged material will be disposed of at LA-5 ocean disposal site. An Exclusion Zone (EZ) will be established for purposes of protection from munitions and explosives of concern (MEC) that may be disturbed within the project area. The EZ area will extend into the water in an arc and the size flex within the project area as the project progresses depending on the work activity. Work hours for the project are anticipated to be 24/7 during high production times. The EZ will extend into the water and may impact marine vessel traffic, swimmers and divers. Only authorized personnel will be allowed into the EZ. Mariners are requested to transit the area with caution. For more details or comments contact Erick Myers at 619-233-0178. Chart 18773

There will be hazardous operations conducted in the Fleet Training Area Hot (FLETA HOT) until 1 January, 2024. Mariners are requested to transit the area with caution. For more details or comments contact Darrel Rumsey at 619-545-1744

(1) IN AREA BOUNDED BY: 32-33-00N 118-25-00W 32-35-00N 118-16-00W 32-35-00N 117-4-000W 117-40-00W 31-55-00N 31-55-00N 118-25-00W 32-33-00N 118-25-00W TO POINT OF ORIGIN. B. HAZARDOUS OPERATIONS REQUEST (SOAR): (1) IN AREA BOUNDED BY: 32-52-42N 119-11-58W 33-08-04N 118-52-05W 33-08-04N 118-46-02W 33-03-52N 118-41-48W 33-02-32N 118-43-33W 32-58-53N 118-43-31W 32-47-40N 118-32-21W 32-36-55N 118-45-00W 32-36-55N 118-56-57W

Chart 18749

SOUTHERN CALIFORNIA-LOS ANGELES/LONG BEACH HARBOR-BRIDGE

SOUTHERN CALIFORNIA-NATIONAL CITY-MARINE CONSTRUCTION

SOUTHERN CALIFORNIA-OFFSHORE-HAZARDOUS OPERATIONS

A. HAZARDOUS OPERATIONS REQUEST (FLETA HOT):

Chart 18749

Chart 18744

Chart 18022

LNM: 35/23

LNM: 17/23

LNM: 37/23

INM: 32/23

LNM: 26/22

LNM: 30/22

LNM: 35/23

SOUTHERN CALIFORNIA-OFFSHORE-HAZARDOUS OPERATIONS C. HAZARDOUS OPS REQUEST (SHOBA WITH BOTH EXTENSIONS):

(1) AREA BOUNDED BY FOLLOWING COORDS: 22-55-00 N 118-25-00 W 32-55-00 N 118-15-00 W 32-40-00 N 118-15-00 W 32-40-00 N 118-35-00 W 32-45-00 N 118-35-00 W TO POINT OF ORIGIN. Charts: 18700 18720 18740

SOUTHERN CALIFORNIA-OXNARD-DOCK REPLACEMENT Anchor QEA is conducting a dock replacement for Anacapa Isle Marina of Docks A through E, & G in Channel Islands Harbor, Oxnard, California at 34-10-22N, 119-13-37W from 1 June, 2023 until 13 March, 2024. Vessels will be monitoring VHF-FM Chan. 16. Mariners are requested to transit the area with caution. For more details or comments contact Armando Alonso at 805-814-4010.

SOUTHERN CALIFORNIA-POINT CONCEPTION-NOAA BUOY DEPLOYMENT NOAA's Pacific Marine Environmental Laboratory deployed a buoy 11 nautical miles due west of Point Conception, CA. at 34-27-31N 120-41-10W. The buoy named Harvest 22 has a yellow top with gray sides and a flashing amber light every 4 seconds. Mariners are advised to use due caution when transiting this area. For more details or comments contact Cabot Zucker at 425-477-9554.

Kinnetic Laboratories, Inc and Diaz Yourman, Inc. will be participating in marine operations in the vicinity of the Federal Channel within the Channel Islands Harbor and Port Hueneme 18-24 September, 2023 from 7:00am to 7:00pm. The 32' R/V DW HOOD and a 17' Boston Whaler Skiff will be monitoring VHF-FM Chan. 16. Mariners are requested to transit the area with caution. For more details or comments contact Spencer Johnson at 831-750-8806. LNM: 36/23

SOUTHERN CALIFORNIA-PORT SAN LUIS-MARINE CONSTRUCTION Connolly-Pacific will conduct marine construction to the Port San Luis breakwater from 6:30am to 6:30pm from 10 April, 2023 until 31 December, 2023. DB LONG BEACH will use anchors to position itself along the breakwater. These anchor positions will be marked by round white anchor cans and FI W 2s. Tug PATCONA and Tug LARCONA will be assisting DB LONG BEACH. All vessels will be monitoring VHF-FM Chan. 13, 16, and 79a. Mariners are requested to transit the area with caution. For more details or comments contact Tobey Walker at 562-577-0730 or John Riley at 562-577-3602.

CORONADO BAY BRIDGE MAINTENANCE-Scaffolding installed between piers 11-12, 12-13, and 13-14, reduces vertical clearance by more than 8'. The upstream and downstream lower edges of the scaffolding are lighted at night with red lights. For more details or comments contact the Coast Guard Bridge Office at 510-437-3461.

The Honor Foundation will be sponsoring the Swim for Special Operations Forces (SOF) event on 16 September, 2023 from 8:00am to 11:30am approximately at 32-42-27N 117-10-37W. This event will consist of approximately 120 participants swimming on a course starting in Glorietta Bay on Coronado Island, proceeding to Tidelands Park, moving north along the shoreline to Bayview Park, then crossing the channel to the USS MIDWAY. A special local regulation will be in effect encompassing all navigable waters around the swim course from 7:30am to 12:00pm. Mariners will be prohibited from transiting through the special local regulation area during this period. For more details or comments, contact Jason Goyanko at 571-428-5354.

Windward Environmental LLC will be conducting an in-water study in the vicinity of Tenth Avenue Marine Terminal in San Diego Bay, CA from 14 September, 2023 until 17 September, 2023. Operations will be conducted daily starting at 7:00am until 5:00pm. The study will be bounded by the following coordinates:

R/V CAYUSE, R/V ZEPHYR, NOBILIS and D'ANGLER will be monitoring VHF-FM Chan. 16. The sampling vessel is typically stationary during work and requires approximately five minutes to retrieve their equipment. Mariners are requested to transit the area with caution. For more details or comments contact Thia Do at 206-812-5407.

SOUTHERN CALIFORNIA-SAN DIEGO-MARINE CONSTRUCTION R.E. Staite Engineering Inc. will be conducting marine construction associated with a quaywall that is located between the Naval Base Point Loam Fluel Pier and Pier 122 in San Diego from 18 September, 2023 until 24 April, 2024 at 32-42-00N 117-14-19W. Vessels JEANIE R, flexi floats and various work boats will be monitoring VHF-FM Chan. 16. Mariners are requested to transit the area with caution. For more details or comments contact R.E. Staite Engineering, Inc. at 619-233-0178 or restaite@restaite.net.

LNM: 37/23

SOUTHERN CALIFORNIA-SAN DIEGO BAY-MARINE EVENT

SOUTHERN CALIFORNIA-SAN DIEGO BAY-BRIDGE

Chart 18773

SOUTHERN CALIFORNIA-SAN DIEGO BAY-MARINE RESEARCH

32-41-44N 117-09-00W

32-41-36N 117-09-07W

32-42-15N 117-09-41W 32-42-05N 117-09-50W

LNM: 33/23

LNM: 35/23

LNM: 13/20

LNM: 20/23

LNM: 19/23

LNM: 13/22

LNM: 15/23

SOUTHERN CALIFORNIA-PORT HUENEME-MARINE OPERATIONS

Chart 18725

Chart 18720

Chart 18725

Chart 18773

Chart 18773

Charts: 18772 18773

R.E. Staite Engineering Inc. will be conducting marine construction at MZB VOR Mission Bay Island in San Diego from 25 September, 2023 until 30 March, 2024 at 32-46-55N 117-13-30W. P/B JEANIE R, W/B JOHN DRAKE and skiffs will be monitoring VHF-FM Chan. 16. Mariners are requested to transit the area with caution. For more details or comments contact R.E. Staite Engineering, Inc. at 619-233-0178 or restaite@restaite.net.

SOUTHERN CALIFORNIA-SAN DIEGO-MARINE CONSTRUCTION R. E. Staite Engineering Inc. will conduct marine construction at the Continental Maritime of San Diego's Wharves 2 and 7 at 32-41-39N 117-08-58W. Construction will start 15 September, 2023 until 31 December, 2023. RES 150, crew boat JOHN DRAKE, Tug KILLEEN and push boat JENNIE R will be monitoring VHF-FM Chan. 16. Mariners are requested to transit the area with caution. For more details or comments contact Erick Myers at 619-233-0178.

The San Diego Yacht Club will be sponsoring the One Design Weekend Monthly Series on various dates throughout CY2023. The event is scheduled for September, 14-15 October, 11-12 November, and 9 December, 2023. The events will involve approximately 30 sailing vessels racing on a course in Coronado Roads, CA. The course will be centered at approximately 32-39-30N 117-11-40W and will extend southwest up to 1.2 nm. Mariners are requested to transit the area with caution. For more details or comments contact Jeff Johnson at 619-933-9922. Chart 18773

Enviro-Sports Productions, Inc. will be sponsoring the San Diego Sharkfest Swim on 21 October, 2023 from 9:00am to 10:00am in San Diego Bay. The event will involve approximately 300 participants swimming across the Federal Channel from Fifth Avenue Landing in San Diego to Tidelands Park on Coronado Island. A marine event special local regulation zone will be in effect from 9:00 AM to 10:00 AM encompassing all navigable waters around the marine event location. Mariners will be prohibited from transiting through the special local regulation area during this period. For more details or comments, contact David Horning at 415-310-0788.

SOUTHERN CALIFORNIA-SAN MATEO PT. -BUOY DEPLOYMENT A Waverider buoy has been deployed 5 NM southwest of San Mateo Pt. in position 32-20-11N 117-39-31W. The buoy was deployed on 26 May, 2023. The buoy is operated by Scripps Institute of Oceanography and is 3-foot diameter sphere with an attached telemetry whip antenna and a nighttime yellow color warning flashing light. The light timing sequence is a series of 5 flashes at 1-second intervals with a period of 20 seconds between each series. Visual range is one kilometer. The buoy is painted yellow and marked "Wave Buoy" with the phone number 858-534-3032. For further comments or details contact Vicki Kellis at 858-534-3032.

SOUTHERN CALIFORNIA-SAN NICHOLAS ISLAND-ATMOSPHERIC BUOY DEPLOYMENT Naval Air Systems Command has deployed an atmospheric sampling buoy 1.5 miles Northeast of San Nicolas Island at 33-18-00N 119-30-55W. The yellow buoy FI Y 3s, is 6 feet above the waterline and 2 feet in diameter. Mariners are requested to transit the area with caution. For more details or comments contact Kyle Edwards at 805-989-0672.

SOUTHERN CALIFORNIA-SANTA BARBARA-AQUACULTURE ESTABLISHMENT Ocean Rainforest will be establishing an Aquafarm, starting on 30 March, 2023, located located 4.3 NM South of Santa Barbara. The site is bound within four yellow boundary marker buoys with a flashing yellow light every 2 seconds (FI Y2s) in the following positions: 34-19-58.53N 119-42-45.72W

34-20-10.12N 119-42-45.72W

Chart 18773

Chart 18773

Chart 18765

Chart 18774

Chart 18720

34-19-59.64N 119-42-07.92W

marking the anchors are 12 on the long axis of each side and 2 between the corner buoys on the short axis. Within the boundary markers will be 188 buoys/floats, see Enclosure AQUACULTURE ESTABLISHMENT.pdf enclosure below. The interior buoys of the aquaculture are in the shape of a rectangle with the outer edge marked with yellow buoys, every other buoy has a flashing yellow light flashing every 2 seconds (FI Y2s). Within the rectangle are 135 small unlit floats marking the cultivation lines. Mariners are advised to remain clear of this area as entanglement with associated equipment may occur. Vessel DANNY C will be conducting the deployment and monitoring VHF-FM Chan. 7 and 16. For more details or comments contact Ocean Rainforest Inc at 805-722-9601 or eliza@oceanrainforest.com.

SOUTHERN CALIFORNIA-SANTA BARBARA-BUOY DELETION

Two buoys in the Santa Barbara Channel have been moved and renamed. Delete the following aids: Santa Barbara Marker Lighted Buoy Fl(1)W 4s 34-24-24N 119-40-44W Santa Barbara Intake Lighted Marker Buoy Fl(1)W 4s 34-24-25N 19-40-46W Replaced with: Santa Barbara Desal Intake Lighted Marker Buoy 1 Fl(1)W 4s 34-24-26.34N 119-40-46.98W Santa Barbara Desal Intake Lighted Marker Buoy 1 Fl(1Y) 6s 34-24-36.05N 119-40-50.02W For further information, mariners can contact the Coast Guard PATON office at 571-607-9967. Chart 18725

SOUTHERN CALIFORNIA-WILMINGTON-PIER CONSTRUCTION

Jilk Heavy Construction Co. will be conducting pier construction at the Marine Oil Terminal Berth 167-169 in Willmington, CA. Operations will be

INM: 37/23

LNM: 35/23

LNM: 03/23

LNM: 37/23

LNM: 23/23

LNM: 39/22

LNM: 11/23

LNM: 34/23

SOUTHERN CALIFORNIA-SAN DIEGO-MARINE CONSTRUCTION

SOUTHERN CALIFORNIA-SAN DIEGO-MARINE EVENT

SOUTHERN CALIFORNIA-SAN DIEGO-MARINE EVENT

34-20-11.23N 119-42-07.24W

In line with the outer boundary buoys are small unlit floats that are marking the anchors associated with the Aquaculture area, the total buoys

Charts: 18720 18725

SOUTHERN CALIFORNIA-WILMINGTON-PIER CONSTRUCTION conducted until 07 November, 2023 during daylight hours, Monday through Friday. Jilk Heavy Construction's 100'x110' Flexi-float mounted barge

Charts: 18749 18751 WASHINGTON- OFFSHORE WASHINGTON-SALMON FISHERIES NMFS has taken inseason action in the commercial salmon troll fishery north of Cape Falcon. Effective 7- 30 September, 2023 for the commercial

transit the area with caution. For more details or comments contact Joe Salgado at 310-505-0142 or Joe Carrico at 310-505-7346.

SECTION VIII - LIGHT LIST CORRECTIONS

|--|

(1)	(2)	(3)	(4)	(5)	(6)	(7)	(8)
No.	Name and Location	Position	Characteristic	Height	Range	Structure	Remarks

crane will be located at various points along berths 168-169 and berths 192-193 and will be moored with the use of spods. Alongside will be several 18' work skiffs at 33-45-20N 118-16-04W. All floating and land-based equipment will be monitoring VHF-FM Chan. 16. Mariners are requested to

None

None

(N

PUBLICATION CORRECTIONS

ENCLOSURES

REPORT OF DELAY AT DRAWBRIDGE

Charts: 18500 18520 18580 18600 18620

Delay_Report_11-2017.pdf

vessel per landing week.

Use link above to Report a Delay at a Drawbridge.

	LNM:	06/07
CALIFORNIA - SANTA BARBARA TSS AND CHANNEL ISLANDS ATBA GRAPHIC		
new-protections.jpg		
See link above.	LNM:	21/23
NORTHERN CALIFORNIA-DELTA & RIVERS-AMERICAN RIVER-BRIDGE		
AmRiv_SiltCurtain_BargeLocation.pdf CAPITAL CITY HWY (ROUTE 51) BRIDGE-See link above for barge and silt curtain locations.		
	LNM:	22/22
NORTHERN CALIFORNIA-SAN FRANCISCO BAY-BRIDGE		
PlatformLighting_GG_Bridge_25May23.pdf		
GOLDEN GATE BRIDGE-Temporary Platform Location and Lighting revised 25 May, 2023.	LNM:	22/23
NORTHERN CALIFORNIA-SAN FRANCISCO BAY-BRIDGE		
R-SR_Bridge_Temp_Platform_Lighting.pdf RICHMOND-SAN RAFAEL BRIDGE- See link above for temporary underdeck platform lighting for concrete and steel	repairs. LNM:	48/21
	LINI'I.	10/21
NORTHERN CALIFORNIA-DELTA & RIVERS-SACRAMENTO RIVER-BRIDGE		
ButteConstructionLighting-BuoyLine.pdf REPLACEMENT BUTTE CITY BRIDGE-See link above for temporary construction trestle and lighting and proposed but	•	
	LNM:	36/22
NORTHERN CALIFORNIA-DELTA & RIVERS-SAN JOAQUIN RIVER-BRIDGE		
TemporaryBridge_FalseworkLighting.pdf		
CROWS LANDING REPLACEMENT-See link above for temporary falsework, temporary bridge, the temporary navigation lighting plan.		-
	1 8 18 4	0.0100

salmon troll fishery in the area between the U.S./Canada Border and Cape Falcon, landing and possession limit of 15 chinook and 100 coho per LNM: 37/23

LNM: 27/23

LNM: 36/22

NEVADA-ARIZONA-COLORADO RIVER-BRIDGE		
RockAccessPad_Lighting02.pdf		
NEW LAUGHLIN-BULLHEAD CITY BRIDGE-See link above for temporary rock access pad and temporary bridge l	ighting. LNM:	15/23
		-, -
NORTHERN CALIFORNIA-MONTEREY BAY-SURVEY OPERATIONS		
MONTEREY BAY-SURVEY OPERATIONS.pdf see link above.		
	LNM:	04/23
SOUTHERN CALIFORNIA-SANTA BARBARA-AQUACULTURE ESTABLISHMENT		
AQUACULTURE ESTABLISHMENT.png see link above.		
	LNM:	03/23
SOUTHERN CALIFORNIA-CHANNEL ISLANDS HARBOR-BRIDGES		
Channel_Islands_Bridge_Rehab.pdf CHANNEL ISLANDS BLVD EAST (MANDALAY BAY) & CHANNEL ISLANDS BLVD WEST (EDISON CANAL) BRIDGES flexi-floats.	S-Lighting o	liagram for cofferdams and
	LNM:	06/23
NORTHERN CALIFORNIA-DELTA & RIVERS-PETALUMA RIVER-BRIDGE		
HWY37FenderDamage.pdf		
HIGHWAY 37 BRIDGE-Open link above for location and depiction of fender damage.		
	LNM:	26/23
CALIFORNIA - SANTA BARBARA - TRAFFIC SEPARATION (TSS) EXTENDED		
TSS_Circ.78.pdf		
See link above.		
	LNM:	21/23
CALIFORNIA – CALIFORNIA COAST-VOLUNTARY VESSEL SPEED REDUCTION		
2023 NOAA USCG EPA VSR2.pdf		
See link above. Charts: 18468 18640 18700 18720 18740	LNM:	20/23
	LINPI.	20/23
SOUTHERN CALIFORNIA - CHANNEL ISLANDS - AREA TO BE AVOIDED (ATBA) ENLARGED		
ATBA_Circ.342.pdf		
See link above.	LNM:	21/23
		,
SOUTHERN CALIFORNIA-PORTS OF LOS ANGELES/LONG BEACH-LA/LB HARBOR-BRIDGE		
V_Thomas_Platform_Lighting1.pdf		
See link above for platform lighting for Vincent Thomas Bridge.	LNM:	28/19
		, -

NEVADA-ARIZONA-COLORADO RIVER-BRIDGE

THE LOCAL NOTICE TO MARINERS IS AVAILABLE ON THE WORLD WIDE WEB AT HTTPS://WWW.NAVCEN.USCG.GOV

W. J. George, CDR U.S. Coast Guard Chief Waterways Management Branch

U.S. COAST GUARD REPORT OF DELAY AT DRAWBRIDGE PER 33 CFR 117.5

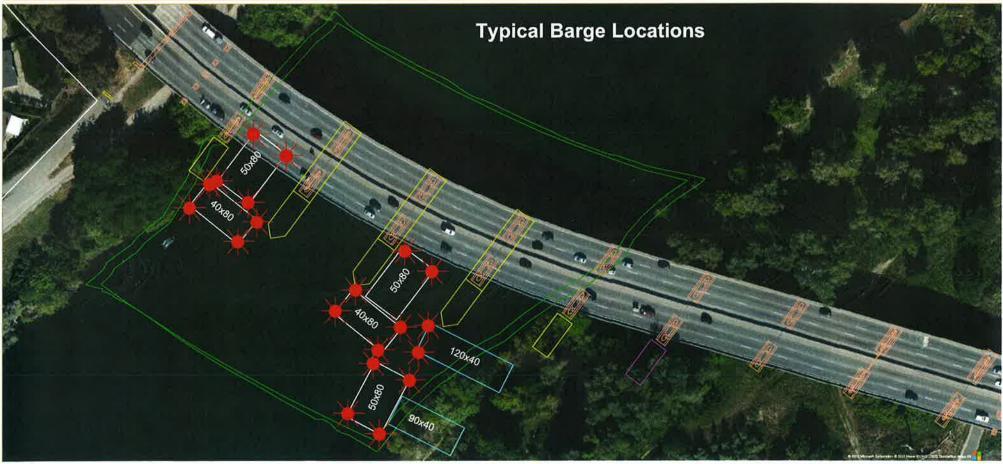
BRIDGE NAME:	DATE:	
MILE :WATERWAY:		
1. Name/ Type of Vessel:	Direction of Travel :	
2. Vessel Owner (Name):		
(Address):		
3. Name of Pilot (if applicable):		
(Address):		
4. Time vessel signaled for bridge open	ing:	_
5. Location of vessel when signal was g	given:	_
6. Time and location of vessel when del	lay began:	
	: () Radio () Sound () Visual.	
(If sound or visual signal was used, sp	pecify:)	
8. Time bridge operator acknowledged	signal:	
9. Method of bridge operator acknowled	dgement: () Radio () Sound () Visual	
(If sound or visual signal was used, sp	pecify:)	
 10. Did bridge operator acknowledgeme () Could be opened immediately? () Could not be opened immediately 	?	
11. If land traffic crossed the bridge:		
Time land traffic started across the b	oridge	
	e bridge	
Duration land traffic stopped on the b	bridge	
12. Time drawbridge opened for naviga	ation	
13. Additional comments:		
I certify the above information is true to t in levying fines against the bridge owner.	the best of my knowledge and understand this statement may be used by the U.S. Co	cast Guard
Signature		
Telephone		
Mariners may complete and return to:		
Commander (dpw) Eleventh Coast Guard District Coast Guard Island, Building 50-2 Alameda, CA 94501-5100 Attn: Bridge Office	Fax: (510) 437-5836Email: Carl.T.Hausner@uscg.mil	
Questions? Please contact: Carl Hausner Office: (510) 437-3516 Cell: (510) 219-4366	r, Bridge Administrator, Eleventh Coast Guard District	

Mariners are reminded not to require bridge openings for appurtenances nonessential to navigation, per 33 CFR 117.11





<u>Rehabilitation and Modification Project</u> Capital City (CA Route 51) Bridge, Mile 4.0, American River

Typical Barge Location and Typical Barge Lighting




Each corner of each barge is lighted at night with steady burning all-round red light, visible at 2,000 by approaching vessels. All vessels transiting the project area should use extreme caution. Turbidity curtians will be placed at different locations during the project. The next four diagrams show the proposed location of the curtains.



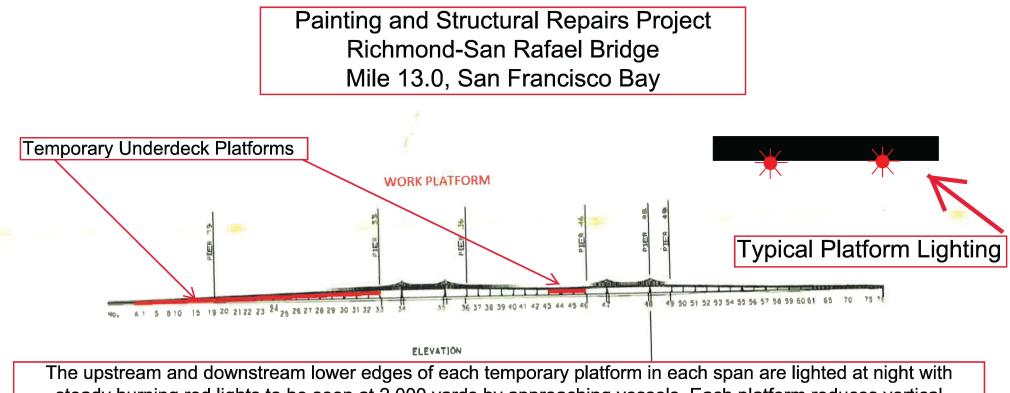




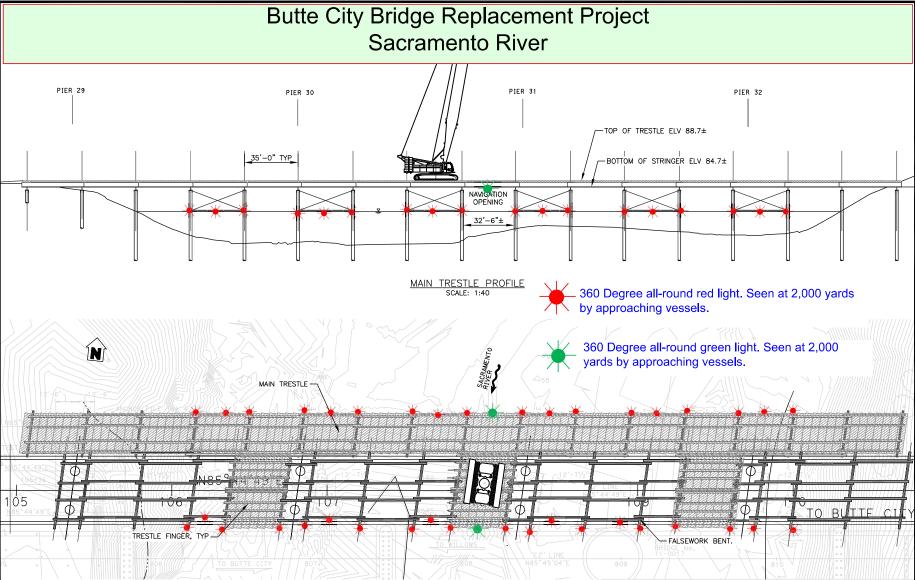




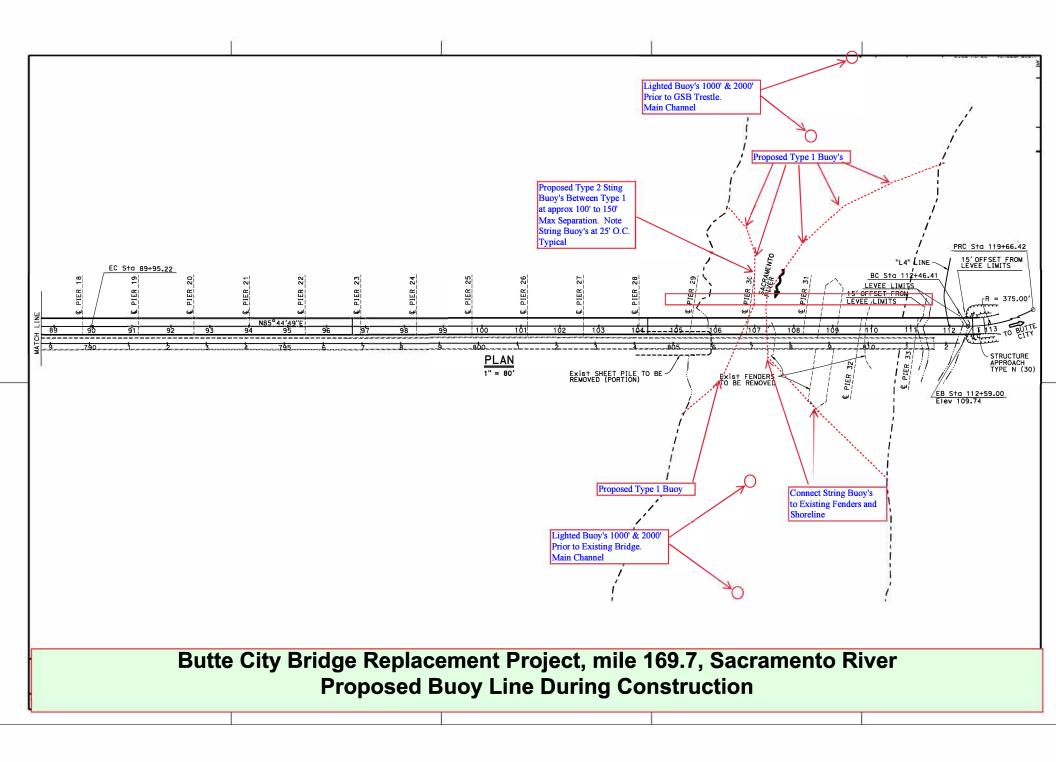
Four 54 ft wide temporary platforms are installed in the main span below low steel of the bridge, in relation to centerline of the span; two south of the north tower and two north of the south tower, reducing vertical clearance by no more than 14 feet. The upstream and downstream lower edges of the temporary platforms will be lighted at night with steady burning red lights visible at 2,000 yards by approaching vessels.

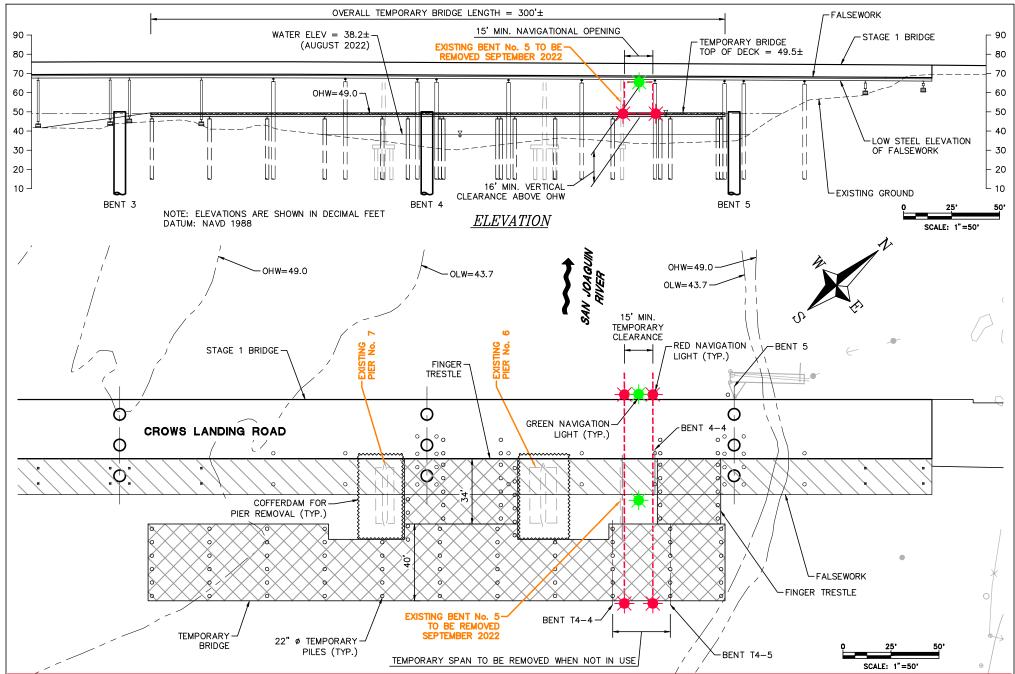


steady burning red lights to be seen at 2,000 yards by approaching vessels. Each platform reduces vertical clearance by no more than 3 feet.



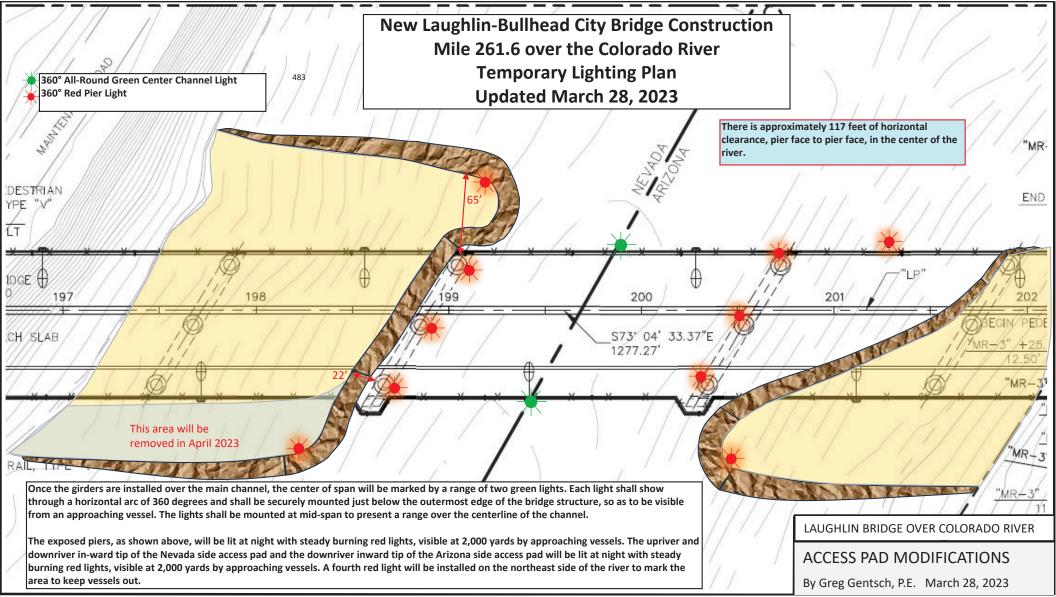
The upriver and downriver ends of the trestle piles and crossbeams are lighted at night with steady burning red lights. The upriver and downriver low steel of the temporary navigation span, in the center of the river, is lighted at night with steady burning green lights, which identifies the center of the temporary navigation span.





Temporary Navigation Lighting-Crows Landing Bridge Replacement Project - San Joaquin River

The temporary bridge, the replacement bridge and existing bridge will be lighted at night with two red lights marking the temporary navigation channel. The temporary falsework will be lighted, upriver and downriver, with green lights marking the center of the temporary navigation channel. During construction the temporary navigation channel will provide a horizontal clearance of 15 feet and a vertical clearance at Ordinary High Water of 16 feet.





RESEARCH EQUIPMENT IN WATER

Monterey Bay February 2023


SAILDRONE, INC. will operate an Unmanned Surface Vehicle called Saildrone conducting research in the Monterey Bay in the vicinity of position of 36° 42.7'N, 122° 11.2'W

VESSELS ARE REQUESTED TO TRANSIT THE AREA WITH CAUTION, AND REMAIN GREATER THAN 500 METERS AWAY FROM THE RESEARCH EQUIPMENT.

Saildrones are wind powered Unmanned Surface Vehicles that carry important oceanographic and fisheries acoustics research instrumentation and are controlled from shore through satellite communications.

- Color: Orange
- Light: white all-round light
- Radar Reflector: Yes
- Notation: "Saildrone"

- Length: 23 ft & Width: 2 ft
- Height: 16 ft above water line
- Draft: 6 ft, Avg. speed: 3 kts
- GPS / AIS / Cameras: Yes

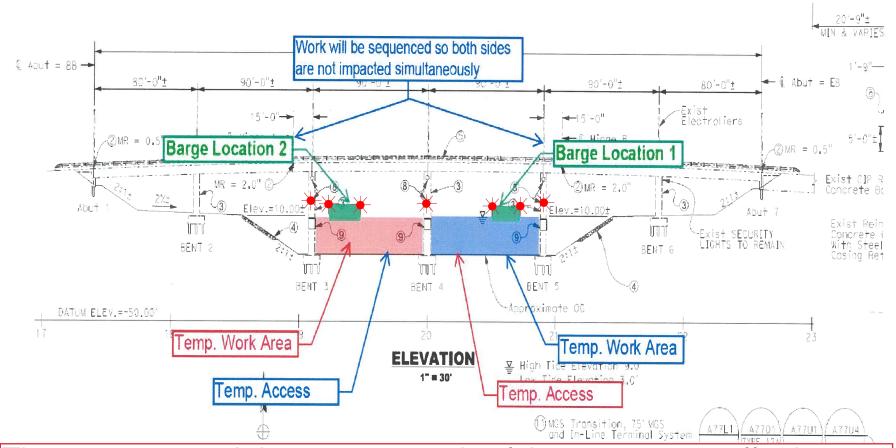


SAILDRONE MISSION CONTROL (510) 722-6070 <u>missioncontrol@saildrone.com</u>



Rehabilitation of the Channel Islands Blvd West Bridge (Edison Canal) over Channel Islands Harbor

Flexi-Float and Cofferdam Lighting



The upstream and downstream ends of the temporary cofferdams and each corner of each flexi-float barge shall be lighted at night with steady burning red lights visible at 2,000 yards by approaching vessels. Only one span will be worked on at any one time, leaving the other span available for mariners.

Fender Damage Highway 37 Bridge, mile 1.0, Petaluma River

Area of Damaged Fender

To Novato

To San Pablo Bay

Damaged upstream northwest fenders. Part of fender system encroaching 20-30 feet in main navigation span, unknown enchroachment underwater. Mariners are urged to use extreme caution when transiting the bridge. The damaged system may not offer protection for vessels or the bridge is contact is made.



Telephone: +44 (0)20 7735 7611 Fax: +44 (0)20 7587 3210

COLREG.2/Circ.78 28 November 2022

F

TRAFFIC SEPARATION SCHEMES AND ASSOCIATED MEASURES

The Maritime Safety Committee, at its 106th session (2 to 11 November 2022), having 1 considered the recommendation made by the Sub-Committee on Navigation, Communications and Search and Rescue at its ninth session (21 to 30 June 2022), and in accordance with the Procedure for the adoption and amendment of traffic separation schemes, routeing measures other than traffic separation schemes, including designation and substitution of archipelagic sea lanes, and ship reporting systems (resolution A.858(20)), adopted traffic separation schemes and associated measures, as follows:

- .1 amended traffic separation schemes and associated measures Approaches to the Chornomorsk, Odesa and Pivdennyi ports, which replace the existing traffic separation schemes Between the ports of Odessa and Ilichevsk and In the approaches to the ports of Odessa and Ilichevsk (COLREG.2/Circ.14, paragraphs 1.1.2 and 1.1.3); and
- .2 amendments to the traffic separation scheme In the Santa Barbara Channel (COLREG.2/Circ.64, annex 6),

as set out in annexes 1 and 2, respectively.

2 Accordingly, the aforementioned traffic separation schemes and associated measures will be implemented at 0000 hours UTC on 1 June 2023.



ANNEX 2

AMENDMENTS TO THE TRAFFIC SEPARATION SCHEME "IN THE SANTA BARBARA CHANNEL"

In the Santa Barbara Channel

(Reference charts: United States 18700, 2013 edition; 18720, 2020 edition; and 18721, 2009 edition.

Note: These charts are based on North American 1983 datum)

Part II Between Point Conception and Point Arguello

The description of the traffic separation scheme in part II "Between Point Conception and Point Arguello" is replaced by the following:

(a) A separation zone is bounded by a line connecting the following geographical positions:

(1) 34°20'.84 N, 120°30'.28 W	(13) 34°29'.15 N, 121°06'.94 W
(6) 34°19'.88 N, 120°30'.59 W	(14) 34°28'.19 N, 121°07'.26 W

(b) A traffic lane for westbound traffic is established between the separation zone and a line connecting the following geographical positions:

(7) 34°21'.80 N. 120°29'.96 W (15) 34°30'.11 N, 121°06'.63 W

(c) A traffic lane for eastbound traffic is established between the separation zone and a line connecting the following geographical positions:

(12) 34°18'.92 N, 120°30'.91 W (16) 34°27'.23 N, 121°07'.57 W







To: All Mariners

April 10, 2023

The National Oceanic and Atmospheric Administration (NOAA), with support from the United States Coast Guard (USCG) and Environmental Protection Agency (EPA) is issuing a voluntary 10-knot Vessel Speed Reduction (VSR) request that goes into effect May 1 off of San Francisco, Monterey, and southern California; please see the attached charts. Large ships traveling at 10 knots or less give whales more time to move to avoid a strike, reduce the lethality of a strike should one occur, generate less harmful ocean noise and fewer air emissions. Thus, the goals of these voluntary VSR zones are to reduce the risk of fatal ship strikes to endangered blue, fin, and humpback whales, reduce ocean noise, and protect public health along the California coast. These whale species are protected under the Federal Endangered Species Act (16 U.S.C. 1538 et seq.), the Marine Mammal Protection Act (16 U.S.C. 1361 et seq.), and the National Marine Sanctuaries Act (16 U.S.C. 1431 et seq.). Any unauthorized take of whales, even if unintentional, by vessels transiting in U.S. waters violates federal statutes.

The voluntary VSR requests will be in effect May 1 to December 15, 2023 for all VSR zones off

California, as shown in the attached charts. Note the expansion of the northern VSR zone throughout Monterey Bay National Marine Sanctuary, and the southern California VSR zone expansion to include recent International Maritime Organization modifications to the Santa Barbara Channel Traffic Separation Scheme (TSS) and Area To Be Avoided (ATBA). NOAA, USCG, and EPA request that all vessels 300 gross tons (GT) or larger reduce speeds to 10 knots when transiting within the designated VSR zones and prioritize use of the western traffic lane of the San Francisco TSS when traveling in the San Francisco Offshore TSS. Vessels may deviate from the speed and routing recommendations whenever necessary to maintain safe maneuvering.

We request your cooperation with the voluntary VSR requests to protect the health of coastal communities and whales that annually migrate to and through these zones to feed. All transits by vessels 300 GT or larger are analyzed by NOAA via Automatic Information System (AIS) data provided by USCG to assess the cooperation of your company along with industry as a whole.

NOAA, USCG, and EPA are committed to the long-term protection of nationally significant marine resources and public health by enhancing marine safety and environmental awareness in the maritime community. If you have questions, please contact Sean Hastings, 805-705-1790, <u>sean.hastings@noaa.gov</u>.

NOAA, USCG, and EPA commend your commitment to protecting endangered and threatened whales and protecting public health by cooperation with the 10 knot VSR requests and working towards a goal of 100% cooperation in 2023.

Willie J. Donlos

William J. Douros, Regional Director NOAA Office of National Marine Sanctuaries West Coast Region

Andrew M. Sugimoto, Rear Admiral U.S. Coast Guard District Eleven

Scott Rum

Scott M. Rumsey, Acting Regional Administrator NOAA National Marine F isheries Service West Coast Region

1/2 1. Jul

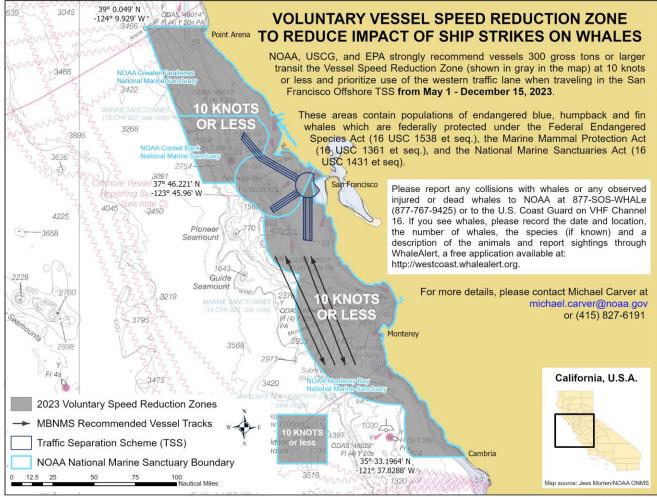
Kerry Drake, Acting Regional Administrator Environmental Protection Agency Region 9







2023 Voluntary Vessel Speed Reduction Zones – San Francisco and Monterey Bay Region



NOAA Chart 501

This map is not to be used for navigational purposes

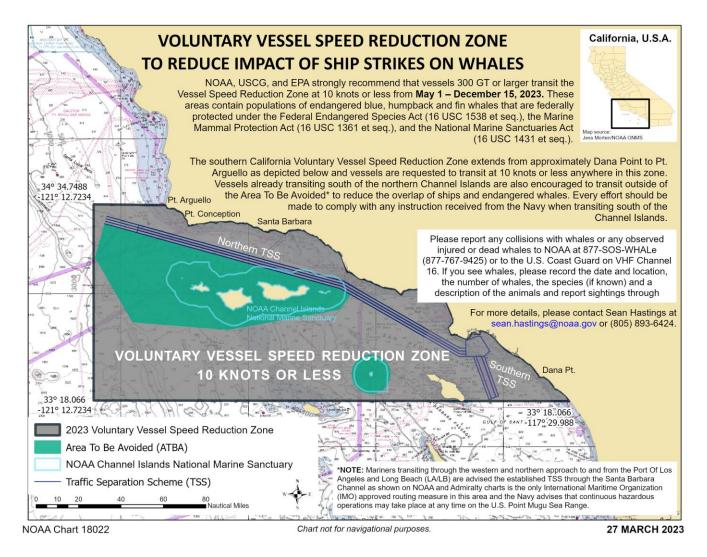
20 APRIL 2023







2023 Voluntary Vessel Speed Reduction Zone – Southern California Region





SN.1/Circ.342 28 November 2022

ROUTEING MEASURES OTHER THAN TRAFFIC SEPARATION SCHEMES

1 The Maritime Safety Committee, at its 106th session (2 to 11 November 2022), having considered the recommendation made by the Sub-Committee on Navigation, Communications and Search and Rescue at its ninth session (21 to 30 June 2022), and in accordance with the *Procedure for the adoption and amendment of traffic separation schemes, routeing measures other than traffic separation schemes, including designation and substitution of archipelagic sea lanes, and ship reporting systems* (resolution A.858(20)), adopted routeing measures other than traffic separation schemes, as follows:

- .1 recommended route Off the coast of Shio-no-Misaki;
- .2 amendments to areas to be avoided Off the California coast (resolution A.711(17));
- .3 no anchoring area *In the southern portion of Pulley Ridge*; and
- .4 recommendation on navigation for containerships in the traffic separation schemes Off Vlieland, Vlieland North and Vlieland Junction, Terschelling-German Bight, Off Friesland and German Bight western approach,

as set out in annexes 1 to 4, respectively.

2 Accordingly, the aforementioned routeing measures will be implemented at 0000 hours UTC on 1 June 2023.

NEW TECHNOLOGIES R GREENER SHIPPING

ANNEX 2

AMENDMENTS TO AREAS TO BE AVOIDED "OFF THE CALIFORNIA COAST"

Off the California coast

(Reference charts: United States 18700, 2013 edition; 18720, 2020 edition; 18721, 2009 edition.


Note: These charts are based on North American 1983 datum.)

Description of the area to be avoided

(a) In the region of San Miguel, Santa Rosa, Santa Cruz and Anacapa Islands off the coast of southern California

The existing area to be avoided is replaced by the area bounded by a line connecting the following geographical positions:

- (1) 34°27'.23 N, 121°07'.57 W
- (2) 34°02'.01 N, 119°16'.56 W
- (3) 33°59'.77 N, 119°11'.85 W
- (4) 33°54'.01 N, 119°16'.87 W
- (5) 33°46'.03 N, 120°09'.56 W
- (6) 33°49'.02 N, 120°54'.39 W
- (7) 34°14'.04 N, 121°11'.90 W



A 180 foot long under deck temporary platform will reduce vertical clearance by 5' 4". Each corner and every 50 feet along the the upstream and downstream side of the platform will lighted at night with steady burning red lights visible at 2000 yards by approaching vessels. In a duration of 1-year the platform will progress from the western channel margin light to 250' west of the centerline of the bridge.