

U.S. Department of Homeland Security United States Coast Guard

LOCAL NOTICE TO MARINERS

District: 11

Week: 01/23

CORRESPONDENCE TO: COMMANDER DISTRICT ELEVEN (DPW) COAST GUARD ISLAND BUILDING 50-2 ALAMEDA, CA 94501-5100

REFERENCES: COMDTPUB P16502.6, Light List Volume VI, 2017 Edition, U.S. Chart No.1 12th Edition, and Coast Pilot Volume 7 49th Edition. These publications, along with corrections, are available at: https://nauticalcharts.noaa.gov/

BROADCAST NOTICE TO MARINERS - Information concerning aids to navigation and waterway management promulgated through BNM HB-0014-22, SF-0002-23, LA-0108-22, and SD-0095-22 have been incorporated in this notice, or will continue if still significant.

I through O

I - Interrupted

ABBREVIATIONS

ADRIFT - Buoy Adrift AICW - Atlantic Intracoastal Waterway Al - Alternating B - Buoy **BKW** - Breakwater bl - Blast BNM - Broadcast Notice to Mariner bu - Blue C - Canadian CHAN - Channel CGD - Coast Guard District C/O - Cut Off CONT - Contour CRK - Creek CONST - Construction DAYMK/Daymk - Daymark DBN/Dbn - Daybeacon DBD/DAYBD - Dayboard DEFAC - Defaced DEST - Destroyed DISCON - Discontinued DMGD/DAMGD - Damaged ec - eclipse EST - Established Aid ev - every **EVAL** - Evaluation EXT - Extinguished F - Fixed fl - flash FI - Flashing G - Green GIWW - Gulf Intracoastal Waterway HAZ - Hazard to Navigation HBR - Harbor HOR - Horizontal Clearance HT - Height

A through H

ICW - Intracoastal Waterway IMCH - Improper Characteristic INL - Inlet **INOP** - Not Operating INT - Intensity ISL - Islet Iso - Isophase kHz - Kilohertz LAT - Latitude LB - Lighted Buoy LBB - Lighted Bell Buoy LHB - Lighted Horn Buov LGB - Lighted Gong Buoy LONG - Longitude LNM - Local Notice to Mariners LT - Light LT CONT - Light Continuous LTR - Letter LWB - Lighted Whistle Buoy LWP - Left Watching Properly MHz - Megahertz MISS/MSNG - Missing Mo - Morse Code MRASS - Marine Radio Activated Sound Signal MSLD - Misleading N/C - Not Charted NGA - National Geospatial-Intelligence Agency NO/NUM - Number NOS - National Ocean Service NW - Notice Writer **OBSCU** - Obscured **OBST** - Obstruction **OBSTR** - Obstruction Oc - Occulting ODAS - Anchored Oceanographic Data Buoy

P through Z

PRIV - Private Aid Q - Quick R - Red RACON - Radar Transponder Beacon Ra ref - Radar reflector **RBN** - Radio Beacon **REBUILT - Aid Rebuilt RECOVERED - Aid Recovered** RED - Red Buoy **REFL** - Reflective RRL - Range Rear Light **RELIGHTED** - Aid Relit **RELOC** - Relocated **RESET ON STATION - Aid Reset on Station** RFL - Range Front Light RIV - River RRASS - Remote Radio Activated Sound Signal s - seconds SEC - Section SHL - Shoaling si - silent SIG - Signal SND - Sound SPM - Single Point Mooring Buoy SS - Sound Signal STA - Station STRUCT - Structure St M - Statute Mile TEMP - Temporary Aid Change TMK - Topmark TRLB - Temporarily Replaced by Lighted Buoy TRLT - Temporarily Replaced by Light TRUB - Temporarily Replaced by Unlighted Buoy USACE - Army Corps of Engineers W - White Y - Yellow

Additional Abbreviations Specific to this LNM Edition: None

SECTION I - SPECIAL NOTICES This section contains information of special concern to the Mariner.

SUBMITTING INFORMATION FOR PUBLICATION IN THE LOCAL NOTICE TO MARINERS

A complete set of guidelines with examples and contact information can be found at http://www.pacificarea.uscg.mil/Our-Organization/District-11/Prevention-Division/LnmRequest/ or call Waterways Management Branch at 510-437-2929 or e-mail D11-SMB-D11-LNM@uscg.mil. Please provide all Local Notice to Mariners submissions 14 days prior to the start of operations

LNM: 17/21

BRIDGE INFORMATION- PROJECTS, DISCREPANCIES, CORRECTIONS & REGULATORY

For all bridge related issues, including lighting, operation, obstructions, construction, demolition, etc. contact the Eleventh Coast Guard District Bridge Administrator 24 hour cell phone at 510-219-4366. Flotsam may accumulate on and near bridge piers and abutments. Mariners should approach all bridges with caution. A vessel delay at a drawbridge may be reported to the District Bridge Administrator by telephone, or by using the Delay_Report_11-2017.pdf included in the Enclosures section of this Local Notice to Mariners.

BRIDGE INFORMATION-COMMUNICATIONS PROTOCOL-BENICIA/MARTINEZ UPRR BRIDGE- CARQUINEZ STRAIT

All mariners requiring a bridge lift at the Benicia-Martinez Union Pacific Railroad Bridge, mile 7.0, over the Carquinez Strait, California, should follow the protocol in the document entitled "Coordination of Communications for Union Pacific Railroad Lift Operations." Mariners can download a copy of the document by selecting the link BENICIA-MARTINEZ RR BRIDGE under the QUICK LINKS section at https://www.pacificarea.uscg.mil/vtssf.

CAUTION TO BE USED IN RELIANCE UPON AIDS TO NAVIGATION

The aids to navigation depicted on charts comprise a system of fixed and floating aids to navigation with varying degrees of reliability. Prudent mariners will not rely solely on any single aid to navigation, particularly a floating aid to navigation. With respect to buoys, the buoy symbol is used to indicate the approximate position of the buoy body and the sinker which secures the buoy to the seabed. The approximate position is used because of the practical limitations in positioning and maintaining buoys and their sinkers in precise geographical locations. These limitations include, but are not limited to, inherent imprecision in position fixing methods, prevailing atmospheric and sea conditions, slope of and the material making up the seabed, the fact that buoys are moored to sinkers by varying length of chain, and the fact that the buoy body and/or sinker positions are not under continuous surveillance, but are normally checked only during periodic maintenance visits which often occur more than a year apart. Due to the forces of nature, the position of the buoy body can be expected to shift inside and outside the charted symbol. The mariner is also cautioned that buoys may be extinguished or sound signals may not function as the result of natural causes, collisions, or other accidents. For the foregoing reasons, a prudent mariner must not rely completely upon the position or operation of floating aids to navigation, but will also utilize bearings from fixed objects and aids to navigation on shore. Furthermore, a vessel attempting to pass close aboard always risks collision with a yawing buoy or with the obstruction that the buoy marks.

NAVIGATION CENTER WEBSITE TRANSITION

The U.S. Coast Guard Navigation Center is going to transition the Navigation Center website to a new, enhanced version in the first quarter of 2022. As part of this transition, URLs will be updated across the site including URLs linked to PDFs. Therefore, once the transition is complete, legacy site URLS will no longer function, including bookmarked URLs and URLs used in automatic downloading of data and/or products. Outdated URLs will automatically redirect to the home page of the site, and from there you will be able to easily navigate to your preferred page.

Below are a few of the "old"/new URL pairs listed for your convenience. Please note that the new URLs will not be active until we launch the new website. Of course, once it is launched, the new URLs will be available for re-bookmarking. As a reminder, these are top level URLs that may contain additional links that you use.

This notice will be updated when the final launch date is determined and another notice will be issued to notify you when the site goes live. Questions/concerns may be directed to the NAVCENWebTEAM@uscg.mil.

Local Notices to Mariners (LNMs) Current URLs: https://www.navcen.uscg.gov/?pageName=InmMain Replacement: https://www.navcen.uscg.gov/local-notices-to-mariners-by-cg-district

Light Lists Annual Publication Current URLs: https://navcen.uscg.gov/?pageName=lightLists Replacement: https://www.navcen.uscg.gov/light-list-annual-publication

Light List - Weekly Current URLs: https://navcen.uscg.gov/?pageName=lightListWeeklyUpdates Replacement: https://www.navcen.uscg.gov/weekly-light-lists

Light List - Corrections Current URLs: https://navcen.uscg.gov/?pageName=lightListCorrections Replacement: https://www.navcen.uscg.gov/light-list-summary-of-corrections

LNM: 06/22

NORTHERN CALIFORNIA-RICHMOND HARBOR ENTRANCE CHANNEL-HAZARD TO NAVIGATION

Charts:

18649 18653

DISCREPANCIES (FEDERAL AIDS)

The Coast Guard has received a report of an unmarked barge mooring in the Richmond Harbor Entrance Channel at 37-54-06N 122-23-56W. Mariners are requested to transit the area with caution. For more details or comments contact U.S. Coast Guard Sector Waterways at 415-399-7442.

Mile Rocks Light (LLNR 365) will have a temporarily reduced intensity of 5nm until further notice. Mariners are requested to transit the area with caution. For more details or comments contact LT Miranda Brumbaugh at 510-437-2978 or Miranda.E.Brumbaugh@uscg.mil. LNM: 16/19 18007 18010 18020 18022 18640 18649 18680 Charts:

"The U.S. Coast Guard has become aware that the Range and Sector Light Characteristic labels are not displayed on Electronic Navigational Charts (ENCs) when used in an Electronic Chart Display and Information System (ECDIS) due to limitations of the S-52 ECDIS display specification. Mariners may guery the ENC data directly within ECDIS or refer to the Light List for complete information on Range and Sector Light Characteristics.'

SOUTHERN CALIFORNIA-SAN DIEGO BAY-MINIMIZE WAKE The Navy Port Operations Manager requests that vessels slow to 7 kts when a vessel is moored in restricted area (33 CFR 334.865) located on the northeast side of North Island at 32-42-57N 117-11-22W, between San Diego Channel Lighted Buoy 20 (LLNR 1710) and San Diego Channel Lighted Buoy 22 (LLNR 1830). For more details or comments contact LT Rodriguez at 619-545-3232, Rigoberto.rodriguez3@navy.mil. Chart LNM: 10/22 18773

Coast Guard District Eleven Waterways upgrade to E-Mail capabilities. All future requests for article submission in the District Eleven Local Notice to Mariners are requested to be E-Mailed to D11-SMB-SMB-D11-LNM@uscq.mil at least two weeks prior to the operation. For more details or comments please contact District Eleven Waterways Management Branch at 510-437-2929 or e-mail D11-SMB-D11-LNM@uscg.mil. Coast Guard District Eleven requests all Local Notice to Mariners submissions be E-Mailed to our office at least 14 days prior to the start of operations for timely submittal and publication.

SECTION II - DISCREPANCIES

This section lists all reported and corrected discrepancies related to Aids to Navigation in this edition. A discrepancy is a change in the status of an aid to navigation that differs from what is published or charted.

| LLNR | Aid Name | Status | Chart No. | BNM Ref. | LNM St | LNM End |
|------|---|-------------|-----------|------------|--------|---------|
| 10 | San Diego Bay Approach Lighted Whistle Buoy SD | RAC INOP | 18772 | SD-0070-22 | 38/22 | |
| 125 | Long Beach Light | LT EXT | 18751 | LA-0148-20 | 49/20 | |
| 345 | San Francisco South Traffic Lane Lighted Bell Buoy S | MISSING | 18640 | SF-0042-21 | 09/21 | |
| 360 | San Francisco Approach Lighted Whistle Buoy SF | RAC INOP | 18649 | SF-0040-22 | 17/22 | |
| 365 | Mile Rocks Light | LT EXT | 18649 | SF-0099-22 | 44/22 | |
| 545 | Crescent City Harbor Lighted Whistle Buoy 2 | LT EXT | 18603 | HB-0013-22 | 51/22 | |
| 1485 | San Diego Bay Approach Lighted Whistle Buoy SD | RAC INOP | 18772 | SD-0070-22 | 38/22 | |
| 1493 | San Diego Bay Approach Lighted Bell Buoy 4 | LT IMCH | 18772 | SD-0074-22 | 41/22 | |
| 2295 | Oceanside Breakwater Light 1 | REDUCED INT | 18758 | SD-0080-22 | 44/22 | |
| 2635 | Ship Rock Light | LT EXT | 18757 | LA-0095-21 | 26/21 | |
| 2641 | Isthmus Cove Harbor Reefs Light | STRUCT DMGD | 18757 | LA-0018-21 | 05/21 | |
| 2670 | Santa Catalina Island West End Light | LT EXT | 18757 | LA-0113-19 | 34/19 | |
| 2810 | Anaheim Bay Channel Buoy 7 | OFF STA | 18749 | LA-0062-22 | 30/22 | |
| 3012 | Long Beach Light | LT EXT | 18751 | LA-0148-20 | 49/20 | |

NORTHERN CALIFORNIA-SAN FRANCISCO-MILE ROCKS LIGHT-REDUCED NOMINAL RANGE

SAFETY NOTICE - NAVIGATIONAL RANGE AND SECTOR LIGHTS ON ELECTRONIC CHARTS

SUBMITTING INFORMATION FOR PUBLICATION IN THE LOCAL NOTICE TO MARINERS

LNM: 17/21

LNM: 41/22

LNM: 39/22

| LLNR | Aid Name | Status | Chart No. | BNM Ref. | LNM St | LNM En |
|---------------------|--|--------------------------|-----------------------|--------------------------|-----------------------|--------|
| | (FEDERAL AIDS) CORRECTED | Status | Charle N- | | | |
| 8485 | Lake Tahoe Lighted Danger Buoy Q | OFF STA | | SF-0102-22 | 44/22 | |
| 8360 | Crescent City Harbor Lighted Whistle Buoy 2 | LT EXT | 18603 | HB-0013-22 | 51/22 | |
| 8195 | Humboldt Bay Lighted Buoy 9 | LT EXT | 18622 | HB-0014-22 | 01/23 | |
| 7260 | Channel Light 16 Sacramento River Deep Water Ship Channel Light 20 | MISSING/TRLB | 18661 | SF-0108-21 | 33/21 | |
| 7240 | Channel Light 15 Sacramento River Deep Water Ship | STRUCT DEST/TRLB | 18661 | SF-0127-18 | 34/18 | |
| 7235 | Channel Light 10 Sacramento River Deep Water Ship | MISSING/TRLB | 18661 | | 35/20 | |
| 7210 | Channel Light 10 Sacramento River Deep Water Ship | MISSING/TRLB SINKING | | SF-0101-21 SF-0105-22 | 44/22 | |
| 6855 7210 | San Joaquin River Light 46 Sacramento River Deep Water Ship | STRUCT DEST/TRLB | 18661 18656 | SF-0057-22 SF-0101-21 | 28/22 32/21 | |
| 6685 | San Joaquin River Light 8 | LT EXT/TRLB | 18656 | SF-0109-21 | 02/22 | |
| 6505 | Suisun Bay Channel Lighted Buoy 17 | OFF STA | 18658 | SF-0128-21 | 02/22 | |
| 6433 | Point Edith Crossing Range Front Light | STRUCT DEST/TRLB | 18658 | SF-0067-22 | 32/22 | |
| 6310 | Suisun Bay Channel Buoy 3 | OFF STA | 18656 | SF-0116-21 | 36/21 | |
| 6095 | Mare Island Strait Light 2 | STRUCT DMGD/TRLB | 18655 | SF-0152-20 | 49/20 | |
| 5820 | San Francisco Bay North Channel Lighted Bell Buoy 18 | LT EXT | 18649 | SF-0101-22 | 44/22 | |
| 5730 | Richmond Harbor Channel Light 10 | LT EXT | 18649 | SF-0127-22 | 52/22 | |
| 5725 | Richmond Harbor Channel Light 9 | MISSING/TRLB | 18649 | SF-0098-22 | 43/22 | |
| 5430 | Berkeley Marina Channel Light 2 | LT EXT | 18650 | SF-0086-22 | 40/22 | |
| 4830 | Daybeacon 6 San Leandro Marina Channel Light 1 | SS INOP | | SF-0093-22 | 42/22 | |
| 4740 | San Leandro Bay Airport Channel | STRUCT DEST/TRUB | 18650 | SF-0033-22 | 15/22 | |
| 4710 | B Brooklyn Basin North Channel Light 10 | LT EXT | 18650 | SF-0123-22 | 50/22 | |
| 4684 | Oakland Inner Harbor Turn Basin Light | STRUCT DMGD/TRLB | 18650 | SF-0097-21 | 29/21 | |
| 4680 | Light Oakland Inner Harbor Light 10 | MISSING/TRLB | 18650 | SF-0052-21 | 02/22 | |
| 4625 | Oakland Outer Harbor Range A Rear | LT EXT | 18650 | SF-0092-22 | 42/22 | |
| 4600 | Yerba Buena Island Wharf Light | LT EXT | 18650 | SF-0107-22 | 44/22 | |
| 4245 4335 | Mile Rocks Light Point Blunt Light | lt ext Lt imch | 18649 18650 | SF-0099-22 SF-0002-23 | 44/22 01/23 | |
| 4175 | San Francisco Main Ship Channel Lighted Buoy 4 | LT EXT | 18649 | SF-0087-22 | 40/22 | |
| 4155 | Colorado Reef Lighted Buoy 26 | OFF STA | 18640 | SF-0163-21 | 51/21 | |
| 3970 | Monterey Harbor Light 6 | SS INOP | 18685 | SF-0064-20 | 27/20 | |
| 3970 | Monterey Harbor Light 6 | REDUCED INT | 18685 | SF-0165-21 | 51/21 | |
| 3970 | Monterey Harbor Light 6 | REDUCED INT | 18685 | SF-0121-22 | 49/22 | |
| 3625 | Port Hueneme Channel Lighted Buoy 6 | SINKING | 18725 | LA-0091-22 | 39/22 | |
| 3132 | Terminal Island Channel Lighted Buoy 1 | STRUCT DMGD | 18751 | LA-0027-22 | 16/22 | |
| | 11 | | | | | |

| Name None | Status | | Position | BNM Ref. | LNM St | LNM End |
|------------------|--|----------------------------|----------------|--------------------------|----------------|---------|
| | CREPANCIES | | | | | |
| LLNR None | Aid Name | Status | Chart No. | . BNM Ref. | LNM St | LNM End |
| DISCREPANCIES | (PRIVATE AIDS) CORRECTED | | | | | |
| 8591.1 | Lake Tahoe NASA-JPL Lighted Research Buoy TB2 | Status Unreported | | | 37/22 | |
| 8325 | Pacific Gas and Electric Dike Light | LT EXT | 18622 | HB-0009-21 | 20/21 | |
| 6645.5 | Delta Diablo Outfall Lighted Buoy | LT EXT | | SF-0005-22 | 02/22 | |
| 6624 | New York Slough Koch East Light | LT EXT | | | 39/18 | |
| 6623 | New York Slough Koch West Light | LT IMCH | | | 39/18 | |
| 5877.2 | Buoy 2 San Rafael Rock Quarry Mooring Buoy C | MISSING | 18653 | | 36/18 | |
| 5662 | Buoy 1 Southampton Shoal Outfall Lighted Buoy 2 | LT EXT | 18653 | SF-0059-21 | 14/21 | |
| 5661 | Buoy 1 Southampton Shoal Outfall Lighted | STRUCT DMGD | 18653 | | 52/22 | |
| 5661 | Buoy 1 Southampton Shoal Outfall Lighted | MISSING/TRLB | 18653 | SF-0028-19 SF-0029-20 | 18/21 | |
| 5661 | Southampton Shoal Outfall Lighted | LT EXT/RAC INOP | 18653 | SF-0026-19 | 07/19 | |
| 4828.1 | Anchorage 9 Lighted Mooring Buoy A | LT EXT | 18650 | SF-0012-20 | 04/20 | |
| 4820.2 | Anchorage 9 Lighted Mooring Buoy A | LT EXT | 18650 | SF-0136-21 SF-0012-20 | 04/20 | |
| 4826.2 | Bay Farm Island Light 4 | LT EXT | 18650 | SF-0014-19 SF-0136-21 | 44/21 | |
| 4826 | Bay Farm Island Light 1 Bay Farm Island Light 3 | LT EXT LT EXT | 18650 18650 | SF-0014-19 SF-0014-19 | 05/19 04/19 | |
| 4578 4826 | South Beach Harbor South Entrance Light 1 Bay Farm Island Light 1 | LT EXT | 18650 | SF-0091-20 | 33/20 | |
| 4577 | Light 2 South Beach Harbor North Entrance Light 1 | LT EXT | 18650 | SF-0046-21 | 10/21 | |
| 4576 | South Beach Harbor North Entrance | LT EXT | 18650 | SF-0047-21 | 11/21 | |
| 4402 | Richardson Bay Daybeacon 9 | STRUCT DMGD | 18649 | SF-0086-18 | 23/18 | |
| 4401 | Richardson Bay Daybeacon 8 | DAYMK DMGD | 18653 | | 15/20 | |
| 3420 | Hyperion Lighted Gong Buoy 10 ES | LT EXT | 18744 | | 16/20 | |
| 3400 | El Segundo NRG Energy Buoy 6ES | SINKING | 18744 | LA-0153-21 | 39/21 | |
| 3339.2 | Mooring Buoy REDONDO HARBOR LIGHT | LT EXT | 18744 | LA-0181-18 | 52/18 | |
| 2871 | Long Beach Harbor Brusco Lighted | LT EXT | 18751 | LA-0009-21 | 03/21 | |
| 2764.4 | Buoy Catalina Sea Ranch SE Buoy | MISSING | 18746 | LA-0001-22 | 03/22 | |
| 2289.1 2289.4 | Scripps Waverider Lighted Research Buoy 100 Scripps "CORDC" Lighted Research | OFF STA MISSING | 18765 18765 | | 22/20 22/20 | |
| 2288 | Scripps Waverider Lighted Research Buoy 220 | OFF STA | 18765 | SD-0041-20 | 30/20 | |
| | , 5 | | | SD-0046-22 SD-0041-20 | | |
| 2070 | Coronado Cays Channel Light 7 | STRUCT DEST/TRUB | 18773 | | 31/22 | |
| 2030 | Coronado Cays Channel Daybeacon 3 | STRUCT DEST | 18773 | SD-0087-22 SD-0098-17 | 36/17 | |
| 2056 | Sweetwater Channel Light 6 | STRUCT DEST/TRUB | 18773 | SD-0001-22 SD-0087-22 | 47/22 | |
| 505 1665 | Scripps Waverider Lighted Research Buoy 168 Americas Cup Harbor Daybeacon 2 | LT EXT STRUCT DEST/TRUB | 18620 18773 | HB-0003-22 SD-0001-22 | 14/22 02/22 | |
| | Buoy 092 | | | | | |
| 158 | Scripps Waverider Lighted Research | OFF STA | 18746 | | 45/18 | |

| PLATFORM DIS Name | CREPANCIES CORRE | CTED Status | | Dr | osition | BNM Ref. | | LNM End |
|-------------------------------|--|-----------------------|---|-------------------------|----------------------------------|---------------------|---------------------------|-----------|
| None | | Status | | | | DNP RCI. | LINESC | |
| | | | 011411050 | | | | | |
| This section cont | SECTION III - TE ains temporary change | | | | | | | |
| | lging, testing, evaluatio | | | | | | | |
| EMPORARY CHA | NGES | | | | | | | |
| LLNR | Aid Name | | Status | | Chart No. | BNM Ref. | LNM St | LNM End |
| 280 | Point Sur Light | | Reduced I | ntensity | 18680 | SF-0105-20 | 35/20 | |
| EMPORARY CHA | NGES CORRECTED | | | | | | | |
| LLNR | Aid Name | | Status | | Chart No. | BNM Ref. | LNM St | LNM End |
| lone | | | | | | | | |
| | RARY CHANGES | | | | | | | |
| Name | | Status | ; | P | osition | BNM Ref. | LNM St | LNM End |
| lone | | | | | | | | |
| | RARY CHANGES CO | RRECTED | | | | | | |
| Name | | Status | | P | osition | BNM Ref. | LNM St | LNM En |
| None | | otatat | · | | | Brittich | | |
| | | SECTIO | ON IV - CHART | CORRECTI | ONS | | | |
| his section contains | ction contains correctior s corrective actions affe r to decide which chart(| cting chart(s). | Corrections appear nu | umerically by ch | art number, and p | pertain to that cha | art only. chart correc | tion. |
| Chart Chart Number Edition | Edition Last L Date to Ma | ocal Notice riners | Horizontal Datum Reference | Source of Correction | Current Local Notice to Marir | ners | | |
| . . 2327 91st Ed. | | | NAD 83 | . I . | . 27/97 | | | |
| Main Panel 22 | EW YORK HARBOR - 245 NEW YORK HARE | BOR | | CGD01 | 004NL 074 00 40 | 00.004 | | |
| I . Gre | ATIONAL DOCK CHA | · · · | | Ι. | 001N 074-02-48 | .00100 | | |
| Corrective Action | Object of Corrective Action | | | Position | | | | |
| | t the chart correction ac tors are toward the light | | | | | | | noted. |
| | Bth Ed. 01-JUL-1 geles and Long Beach | | -NM: 21/09 | NAD 83 | | | | 01/23 |
| Main Pane | 1904 LOS ANGELES | AND LONG E | BEACH HARBORS. F | Page/Side: A | NOS | | | |
| ADD | Obstruction in Fee | t; 40 Obstn | Chart No. 1: K41 (N | IOS NW-31347) | 33-45-20. | 650N | 118-13 | 3-37.410W |
| This section cor | ntains advance notice o | f approved pro | TION V - ADVAN jects, changes to aids advised to use cautic | to navigation, o | r upcoming temp | orary changes su | ch as dredg | ing, etc. |
| | | | IARY OF ADVANCED | | - | | | |
| Approved Project(None | <u>s)</u> | | | | | Project Date | Ref. L | NM |
| | | | | | | | | |

Proposed Project(s)

Proposed Change Notice(s)

Charts: 18680 18685

None

SECTION VI - PROPOSED CHANGES

Periodically, the Coast Guard evaluates its system of aids to navigation to determine whether the conditions for which the aids to navigation were established have changed. When changes occur, the feasibility of improving, relocating, replacing, or discontinuing aids are considered. This section contains notice(s) of non-approved, proposed projects open for comment. SPECIAL NOTE: Mariners are requested to respond in writing to the District office unless otherwise noted (see banner page for address).

PROPOSED WATERWAY PROJECTS OPEN FOR PUBLIC COMMENT

Closing

SECTION VII - GENERAL

The U.S. Coast Guard is proposing to permanently discontinue the sound signal on Monterey Harbor Light 6 (LLNR 3970). The current aid is in the approximate position: 36-36-30N 121-53-22W. Direct any questions comments or feedback no later than 07 October, 2022 to LT Miranda

This section contains information of general concern to the Mariners. Mariners are advised to use caution while transiting these areas.

2021 COAST GUARD LIGHT LIST AVAILABILITY 2021 Light Lists are available on the USCG Navigation Center's website at: http://www.navcen.uscg.gov/?pageName=lightLists. Coast Guard Light Lists are a means for communicating aids to navigation information to the maritime public. Local Notice to Mariners will continue to advise Light List corrections and NAVCEN will continue to publish a compilation of corrections. Complete versions of the 2021 Light Lists are updated weekly on the NAVCEN website and mariners should download applicable copies and updates as needed at:

http://www.navcen.uscg.gov/?pageName=lightListWeeklyUpdates. A summary of weekly 2021 Light List corrections are available at: https://www.navcen.uscq.gov/?pageName=lightListCorrections.

NEW LAUGHLIN-BULLHEAD CITY BRIDGE-In-water work continues on construction of the new bridge in position 35-03-17N 114-36-45W. Work is being conducted Monday through Friday, 0630 to 1430, until 03 Oct 23. The access pad on the Arizona side has been reduced exposing piers of the new bridge. The installation of an access pad and silt curtain has begun on the Nevada side of the river. The Arizona side exposed piers and upriver and downriver access pad and the Nevada side silt curtain anchors will be lighted at night with steady burning red lights (see RockAccessPad_Lighting.pdf at the end of this notice). Approximately 117 feet of horizontal clearance will be provided in the center of the river during construction. Precast girders will be installed later in the project once construction of the respective abutments and piers are complete. For on-site conditions contact 702-455-6030 or 702-817-7088, or 702-286-0137. For further information contact the Coast Guard Bridge Office at 510-437-3515.

LOWER COLORADO RIVER-PARKER, AZ-MARINE EVENT The Arizona Dragboat Association will be sponsoring the SouthWest Showdown 12 powerboat races on 03 January, 2023 until 05 January, 2023 from 8:00am to 5:30pm. The event will involve approximately 100 participants racing on a 1000-foot course in the vicinity of La Paz County Park. Mariners are requested to transit the area with caution. For more details or comments contact Jeremy Denny at 602-614-0560.

LOWER COLORADO RIVER-PARKER-MARINE EVENT The Arizona Dragboat Association will be sponsoring the SouthWest Showdown 12 powerboat races from 3 February, 2023 until 5 February, 2023 from 8:00am to 5:30pm. The event will involve approximately 100 participants racing on a 1000-foot course in the vicinity of La Paz County Park. Mariners are requested to transit the area with caution. For more details or comments contact Jeremy Denny at 602-614-0560.

NEVADA – LAKE MEAD ANCHORAGE - NSRA The U. S. Coast Guard is conducting a Navigational Safety Risk Assessment (NSRA) survey of Lake Mead Anchorage which will remain open until 31

This questionnaire seeks to obtain data on the navigational safety of Lake Mead Anchorage, as well as other waterway safety concerns. The Coast Guard will use this information to ensure that the aids are serving their intended purpose. The Coast Guard also uses the concerns of waterways users to assist with other or future waterway management decisions. Any interested company or individual wishing to provide recommendations on existing or additional aids to navigation in this area are welcome to participate by submitting a user survey. To receive further information, contact Sector San Diego Waterways, LTJG Kim at shera.s.kim@uscg.mil.

LNM: 41/22

ARIZONA/NEVADA-COLORADO RIVER-BRIDGE

Brumbaugh at 510-437-2983 or Miranda.E.Brumbaugh@uscg.mil.

NORTHERN CALIFORNIA-MONTEREY-MONTEREY HARBOR LIGHT 6

December 22. Anyone interested in participating can do so by using the following link: https://www.research.net/r/LakeMeadAnchorage

LNM: 28/22

Docket No.

Ref. LNM

LNM: 03/21

LNM: 50/22

LNM: 52/22

LNM: 01/23

The U. S. Coast Guard is conducting a Navigational Safety Risk Assessment (NSRA) survey of Lake Mojave Anchorage which will remain open until 31 December 22. Anyone interested in participating can do so by using the following link: https://www.research.net/r/LakeMojaveAnchorage

This questionnaire seeks to obtain data on the navigational safety of Lake Mojave Anchorage, as well as other waterway safety concerns. The Coast Guard will use this information to ensure that the aids are serving their intended purpose. The Coast Guard also uses the concerns of waterways users to assist with other or future waterway management decisions. Any interested company or individual wishing to provide recommendations on existing or additional aids to navigation in this area are welcome to participate by submitting a user survey. To receive further information, contact Sector San Diego Waterways, LTJG Kim at shera.s.kim@uscg.mil.

NORTHERN CALIFORNIA-ALAMEDA TO PIONEER SEAMOUNT AREA-SEA TRIALS SAILDRONE, INC. is conducting offshore oceanographic research suvey testing and will operate up to five Unmanned Surface Vehicles called SAILDRONE VOYAGER until 31 March, 2023, in the Pioneer Seamount area. The operatations will be conducted within the following coordinates: Survey Site 1:

The saildrone is 30 feet long, 18 feet tall, painted orange and marked SAILDRONE. The Saildrone will broadcast AIS and travel at a speed of 7 knots. Mariners are requested to transit the area with caution and maintain a 500 meters separation from the Saildrone. For more details or comments contact Saildrone mission control at 510-722-6070.

Charts: 18640 18680

Chart 18653

37-26-20N 122-59-50W 37-26-20N 122-52-50W 37-22-20N 122-52-50W 37-22-20N 122-59-50W Survey Site 2: 37-25-20N 123-19-50W 37-25-20N 123-01-50W 37-15-20N 123-01-50W 37-15-20N 123-19-50W

Manson Construction Co. will be conducting marine construction to the wharf at Alcatraz Island at 37-49-36N 122-25-15W. Construction will begin on 20 January, 2023 and be completed on 15 October, 2025. During construction DB HAGAR will be utilizing divers during low tide. Tug WESTAR will be assisting DB HAGAR and monitoring VHF-FM Chan. 13 and 16. Mariners are requested to transit the area with caution. For more details or comments contact Matt Lehmann at 510-529-1583.

CAPITAL CITY HWY (Route 51) BRIDGE-Caltrans is conducting rehabilitation of the bridge until 27 June, 2025. Work will be conducted during daylight hours, 7am to 5:30pm, Monday through Friday, and will include the use of barges, work boats, tugboats, turbidity curtains, and access piers. (See AmRiv_SiltCurtain_BargeLocation.pdf in the enclosure section.). During the workday, barges can be moved for the safety of navigation with one hour notice to the contractor via VHF-FM CH 16 or by cell at 916-532-8208. Mariners should contact the contractor before transiting the bridge to determine location of turbidity curtains. Barges will be unmanned and moored at their work locations overnight. Each corner of each barge will be lighted at night with steady burning red lights. At least 25 feet of horizontal clearance for navigation will be available at all times. Mariners are requested to transit the area with caution. For further information, contact the Coast Guard Bridge Office at 510-437-3461. Chart 18662 LNM: 23/22

TYLER ISLAND ROAD BRIDGE-Due to rising flood waters, the motors of the bridge have been removed to avoid long term damage. The swing span of the bridge will be secured in the closed-to-navigation position until further notice. When closed the bridge provides approximately 13 feet of vertical clearance at mean high water. Vessels should use caution when transiting the bridge during flood waters. For further information contact the Coast Guard Bridge Office at 510-437-3516.

NORTHERN CALIFORNIA-DELTA & RIVERS-MOKELUMNE RIVER-BRIDGE MOKELUMNE RIVER BRIDGE (HWY 12)-Rehabilitation of the bridge continues, Monday through Friday, 7 am to 5 pm, 15 December, 2022 until 21 March, 2023. Floating equipment utilized during the entire project will include a 40' x 80' spudded crane barge, a 28' x 40' supply barge, a 20' push boat, and a 16' skiff boat. The barges will be anchored in either navigational channel next to the bridge during the work day and will be left onscene unmanned overnight. Each corner of each barge will be lighted at night. (See MokeRiverBridge_RehabBargeLights.pdf for typical location and lighting diagram.) Lighted buoys will be deployed to direct mariners to the side of the bridge were no work is being conducted. For navigational safety and to request an opening of the swing span during the project, the bridge will open on signal and the barges moved Monday through Friday 7 am to 5 pm, if at least 4-hours notice is given to the bridge owner and at all other times the bridge will open on signal and the barges moved if at least 10-hours notice is given to the bridge owner. For on-scene conditions, mariners can contact the contractor at 510-774-1204 or 925-658-

BNSF RAILROAD BRIDGE- BNSFs' contractor is replacing the fenders at piers 2 and 3. Work will take place Monday through Friday, 6am to 6:30pm, until 15 January, 2023. One 60' X 80' flexi float barge and one 35' X 110' material barge will be spudded down at the piers (See BNSF_OldRiver_Barge_Lighting.pdf in the enclosure section). During work hours the barges will be in the main navigation span of the bridge and can be moved for the safety of navigation with one hour advanced notice to the contractor at 206-391-5461. After working hours the unmanned barges will be moved behind the wingwall of the pier protection out of the navigation span. Mariners are requested to transit the area with caution. For conditions at the bridge mariners can contact the contractor at 206-391-5461. For further information contact the Coast Guard Bridge Office at 510-437-3515.

LNM: 41/22

LNM: 51/22

LNM: 50/22

LNM: 01/23

LNM: 51/22

NEVADA – LAKE MOJAVE ANCHORAGE - NSRA

NORTHERN CALIFORNIA-DELTA & RIVERS-AMERICAN RIVER-BRIDGE

NORTHERN CALIFORNIA-ALCATRAZ ISLAND-MARINE CONSTRUCTION

NORTHERN CALIFORNIA-DELTA & RIVERS-GEORGIANA SLOUGH- BRIDGE

2672. For further information, contact the Coast Guard Bridge Office at 510-437-3461.

NORTHERN CALIFORNIA-DELTA & RIVERS-OLD RIVER-BRIDGE

Chart 18661

Chart 18661

NORTHERN CALIFORNIA-DELTA & RIVERS-OLD RIVER-BRIDGE CA ROUTE 4 BRIDGE- Critical bridge rehabilitation is taking place 7am to 3:30pm Monday through Friday. The drawspan is secured in the closed-tonavigation position from 27 Oct, 2022 until 23 Apr, 2023. The swing span WILL NOT open for the passage of vessels. A 40'x80' work barge will be employed and tied to one of the bridge piers during this time. Mariners can transit through the construction site at the western most span, between the west bank and Pier 2, or other spans not being occupied by the work barge. For navigational safety, during normal work hours the barge can be moved with 4 hours advance notice by contacting the contractor. At other times, the barge can be moved with 24hrs advance notice. Each corner of the moored barge will be lighted at night with steady burning red lights (See OldRiver_Barge_Lighting_Plan.pdf in the enclosure section). In the closed position, the bridge provides 12' vertical clearance above mean high water. Vessels able to transit the bridge while closed can continue to do so at any time. For conditions at the work site, mariners can contact the contractor at 209-513-7309 or 415-375-5549; or

Caltrans at 209-470-8835 or 209-465-0935. For further information, contact the Coast Guard Bridge Office at 510-437-3461.

REPLACEMENT BUTTE CITY BRIDGE-Construction has started on the project to replace the existing bridge. Work will take place Monday through Friday during daylight hours until 30 September, 2024. Installation of a temporary trestle has begun. Once trestle is in place, falsework will be installed. A temporary navigation span during construction will be just west of the existing bridge's pivot pier, 435 feet west of new bridge abutment, and is lighting at night with a green center channel light on the upriver and downriver portion of the trestle. Red lights will mark low steel of the remaining spans of the trestle. A buoy line will be installed, pending Coast Guard approval, to guide vessels through the bridge construction area (see ButteConstructionLighting-BuoyLine.pdf enclosure at the end of this notice). The temporary navigation span will provide at least 32 feet of horizontal clearance and 14 feet of vertical clearance from ordinary high water to low steel of the temporary trestle. For on-scene conditions contact Golden State Bridge, Inc, at 415-720-6577 or 925-260-0403 or Caltrans at 530-941-8272 or 530-682-3931. For further information contact the Coast Guard Bridge Office at 510-437-3461.

NORTHERN CALIFORNIA-DELTA & RIVERS-SACRAMENTO RIVER-BRIDGE RIO VISTA BRIDGE-Caltrans continues major rehabilitation work on the bridge. Therefore, from 6 a.m. on 14 November 22 until 6 p.m. on 03 March 23, the lift span of the bridge will open on signal if at least a 4-hour notification is given to the drawtender, except from 7 pm to 7 am, the following day, 09, 10, 11, 12 and 13 January 2023, the lift span of the bridge will be secured in the closed-to-navigation position for sheave trunnion and bearing inspections. For further information contact the Coast Guard Bridge Office at 510-437-3516. Chart 18661

RIO VISTA BRIDGE-The upriver and downriver green center channel lights on the lift span are not operational. The red center channel lights show at all times, even when the span is in the fully open-to-navigation position. The bridgetender will be able to inform any vessel requesting an opening when the lift span is fully open. Estimated time of repair is unknown. For further information contact the Coast Guard Bridge Office at 510-437-3516.

TOWER BRIDGE-The lift span of the bridge will be secured in the closed-to-navigation position from 6 a.m. to 10:30 a.m. on 06 January, 2023 for a community event. When in the closed-to-navigation position, the bridge provides 29 feet of vertical clearance at mean high water. For further information contact the Coast Guard Bridge Office at 510-437-3516. LNM: 52/22

CROWS LANDING ROAD BRIDGE-Replacement of the bridge is ongoing. Work is being conducted Monday through Friday 0600 to 1600 until 01 Sep 23. A temporary bridge, with a removable span, will be installed to facilitate construction. With the span removed, the temporary bridge will provide, at a minimum, 15 feet of horizontal clearance. The span will be removed after normal working hours. Temporary falsework will be installed to facilitate construction. The temporary falsework's navigation span will provide 16 feet of vertical clearance at Ordinary High Water when the temporary bridge's removable span is removed. Upriver and downriver red channel margin lights and green center channel lights will mark the temporary navigation span at night. To view the temporary navigation span and lighting, see the TemporaryBridge_FalseworkLighting.pdf enclosure at the end of this notice. Mariners are requested to use extreme caution when transiting the work site. For conditions at the project site mariners can contact the contractor at 916-869-8210 or 559-593-5182. For further information contact the Coast Guard Bridge Office at 510-437-3461.

NORTHERN CALIFORNIA-GOLF OF THE FARALLONES -BUOY DEPLOYMENT Sofar Ocean Technologies will be deploying a buoy in Gulf of the Farallones at 37-45-00N 122-50-18W until 28 February, 2023. A 19 foot C-Dory (CF3571SX) will deploy a vellow buoy FI Y 2.5s to test an oceanographic buoy system. The C-Dory will be monitoring VHF-FM Chan. 16. Mariner's are requested to transit the area with caution. For more details or comments contact Colin Browser at 206-972-7830. Chart 18640

The Coast Guard received a report of a sunken towing vessel in the Pillar Point Harbor at position 37-29-42N 122-29-35W. The T/V CALEB is 94' long, with approximately 3/4 of the vessel visible above the waterline. The vessel is situated on the western side of the harbor with yellow boom surrounding it. Mariners are advised to exercise due caution while transiting in the area. For more details or comments contact LT William Harris at 415-399-7443 or SFWaterways@uscg.mil.

LNM: 23/22

NORTHERN CALIFORNIA-DELTA & RIVERS-SACRAMENTO RIVER-BRIDGE

NORTHERN CALIFORNIA-DELTA & RIVERS-SACRAMENTO RIVER-BRIDGE

NORTHERN CALIFORNIA-DELTA & RIVERS-SACRAMENTO RIVER-BRIDGE

Chart 18661

Chart 18661

NORTHERN CALIFORNIA-DELTA & RIVERS-SAN JOAQUIN RIVER-BRIDGE

NORTHERN CALIFORNIA-HALF MOON BAY-SUNKEN VESSEL

NORTHERN CALIFORNIA-HUMBOLDT BAY-SEASONAL AID DISCONTINUANCE

LNM: 52/22

LNM: 44/22

LNM: 42/22

LNM: 49/22

LNM: 49/22

LNM: 36/22

LNM: 35/22

Humboldt Bay Lighted Bell Buoy 2 (LLNR 8135) has been temporarily discontinued for the 2022-2023 winter season until May 2023. The buoy is scheduled for re-establishment and will be back on-station May 2023. A Synthetic AIS for the aid position is active and will be available year-round for this aid position. For more details or comments contact LCDR Paul Garcia at 510-437-2982 or Paul A.Garcia2@uscq.mil. Charts: 18620 18622

NORTHERN CALIFORNIA-MARE ISLAND-DREDGE OPERATIONS Manson Construction Co. will conduct dredge operations in the vicinity of the Wichels Causeway from 15 October, 2022 until 01 March, 2023. Manson 75 Barge will be pumping dredged materials inland at 38-07-15N 122-16-54W and Derrick Barge EINAR at 38-06-33N 122-16-33W. Operations will be conducted 24 hrs daily. Mariners are requested to transit the area with caution. For more details or comments contact Egli Nicole at 562-400-3309.

The Coast Guard received a report of a sunken partially burned houseboat in the vicinity of Rancho Harbor Marina at position 38-06-30N 121-34-34W. The houseboat is approx. 30 ft long, with none of the vessel visible above the waterline. Mariners are advised to exercise due caution while transiting in the area. For more details or comments contact LT William Harris at 415-399-7443 or SFWaterways@uscg.mil. Chart 18661

Sofar Ocean Technologies will be deploying a buoy in Monterey Bay National Marine Sanctuary at 37-30-00N 122-31-57W. The buoy will be deployed until 06 January, 2023, will be yellow in color and have the flash characteristics of FI Y 2.5s. A 19 foot C-Dory will be monitoring VHF-FM Chan. 16. Mariners are requested to transit the area with caution. For more details or comments contact Ciara Dorsay at 941-961-8543.

A large tree obstruction is stuck in the mud directly in front of Napa River Light 30 (LLNR 6207). Mariners are requested to transit the area with caution and consider this obstruction during inbound and outbound transits.

CS Marine Constructors, Inc. will be conducting pile driving & marine construction operations at the former Gaylord Paper Facility 38-00-58N 121-46-31W located at New York Slough in Antioch, CA during daylight hours until 31 Dec 22. Operations will be conducted with derrick barges DB CARQUINEZ, DB MARE ISLAND and DB STEADFAST along with various flat barges. The barges will be either spudded down or anchored using a fourpoint mooring system marked with 5ft crown buoys. The buoys will be lighted at night with flashing white strobes. All vessels and equipment will be monitoring VHF-FM CHAN 8, 13 and 14. Mariners are request to transit the area with caution. For more details or comments contact Jeff Thompson at (510)719-1246.

FRUITVALE AVE RAILROAD BRIDGE-The lift span of the railroad bridge is kept in the partially opened position providing 80 feet of vertical clearance at mean high water. When the lift span of the railroad bridge is in the partially open position and the bascule span of the adjacent highway bridge is in the closed position, the lift span will show two red 180-degree center span lights on the upstream and downstream lower edge of the span. When the bascule span of the highway bridge is in the fully opened position, the lift span of the railroad bridge will show two 360-degree green lights, providing a range for the centerline of the channel between both highway and railroad bridges. The rail bridge will open fully, on signal, if at least a 2-hour notification is given to the drawtender at the highway bridge. For further information contact the Coast Guard Bridge Office at 510-437-3516.

SAILDRONE, INC. is conducting oceanographic survey operations and will operate an Unmanned Surface Vehicles called Saildrone from 15 January, 2023 until 15 February, 2023. The operations will be conducted offshore Cape Mendocino and bounded by the following coordinates: 40-22-35N 128-38-29W

The saildrone is 72 feet long, 45 feet tall, painted orange with a tri-color light on top and marked SAILDRONE SURVEYOR. Mariners are requested to transit the area with caution. For more details or comments contact Saildrone mission control at 510-722-6070.

NORTHERN CALIFORNIA-OFFSHORE MONTEREY BAY-UNDERWATER OPERATIONS Reef Check Foundation have deployed underwater equipment offshore Monterey Bay, CA within the following coordinates: 36-36-17N 121-52-46W

36-36-18N 121-52-49W 36-36-15N 121-52-50W

40-10-44N 127-50-42W 38-08-12N 127-05-30W 38-50-15N 126-22-00W

Charts: 18680 18685

Chart 18654

Chart 18661

36-36-14N 121-52-46W All equipment will be established until 24 Mar 24. Mariners are requested to transit the area with caution and avoid anchoring within the coordinates

Chart 18685 LNM: 12/21

Chart 18655

NORTHERN CALIFORNIA-MOKELUMME RIVER-ANDRUS ISLAND-SUNKEN VESSEL

NORTHERN CALIFORNIA-MONTEREY BAY-BUOY DEPLOYMENT

NORTHERN CALIFORNIA-NAPA RIVER-LIGHT OBSTRUCTION

NORTHERN CALIFORNIA-NEW YORK SLOUGH-MARINE CONSTRUCTION

NORTHERN CALIFORNIA-OFFSHORE CAPE MENDOCINO-SURVEY OPERATIONS

Charts: 18620 18623 18640

listed above. For more details or comments contact Dan Abbot at 510-684-7835.

The Coast Guard has received a report of downed powerlines in Old River from Mandeville Island to Webb Tract. The downed powerlines have been cut by PG&E and remain laying on the bottom of Old River. Mariners are recommended to avoid anchoring in the area and transit the area with

LNM: 40/22

LNM: 40/22

LNM: 50/22

LNM: 27/22

LNM: 40/22

LNM: 42/21

LNM: 40/22

LNM: 01/23

NORTHERN CALIFORNIA-HUMBOLDT BAY-SEASONAL AID DISCONTINUANCE

Chart 18649

NORTHERN CALIFORNIA-OAKLAND INNER HARBOR-BRIDGE

NORTHERN CALIFORNIA-OLD RIVER-HAZARD TO NAVIGATION

caution. For details or comments contact Coast Guard Sector San Francisco Waterways at 510-612-9729. Chart 18661

The Coast Guard received a report of a sunken vessel in the vicinity of Peytonia Slough State Marine Park in the Peytonia Slough at 38-13-35N 122-02-17W. The vessel is not visible above the waterline, it is situated in the middle of the channel, and has been marked with a red buoy. Mariners are advised to exercise due caution while transiting the area. For more details or comments contact LT Miranda Brumbaugh at 510-437-2978 or Miranda.E.Brumbaugh@uscg.mil.

Pacific Dredge & Construction along with Manson Construction Company will be conducting maintenance dredging operations in the Richmond Inner Harbor from 10 December, 2022 until 30 January, 2023 between 37-54-53N 122-24-46W and 37-54-19N 122-23-56W. Dredge Plant NJORD, tug KATHERINE, tug JEFFREY M, tug PETER M, harbor boat S BASS and three scows will be conducting operations 24hrs a day, 7 days a week. All vessels will be monitoring VHF-FM Chan. 6 and 16. All dredged materials will be disposed of at the Cullinan Ranch Upland Disposal Site. Mariners are requested to transit the area with caution. For more details or comments contact Matt MacArthur at 951-541-6941 or Jorge Tomas at 949-274-5078.

NORTHERN CALIFORNIA-SACRAMENTO RIVER-RANDALL ISLAND-OVERTURNED VESSEL The Coast Guard received a report of a partially overturned pleasure craft in the vicinity of Randall Island at position 38-20-34.8N 121-33-37.2W. The vessel is approx. 20ft long, with approx. 50 percent of the vessel visible above the waterline. Mariners are advised to exercise due caution while transiting in the area. For more details or comments contact LT William Harris at 415-399-7443 or SFWaterways@uscg.mil. Chart 18662 LNM: 50/22

Overhead power cables upstream of Sacramento River at 38-03-54N 121-47-09W have a reported reduced vertical clearance to 119.5'. LNM: 22/16

NORTHERN CALIFORNIA-SACRAMENTO RIVER-SAN JOAQUIN RIVER-GEOTECHNICAL DRILL TESTING Gregg Drilling and Testing will be conducting Overwater Geotechnical Investigations on the Sacramento River at 38-23-43N 121-30-44W, the San Joaquin River to Mokelumne River between 38-12-48N 121-29-43W and 37-54-20N 121-29-57W. R/V QUIN DELTA will be conducting the operations and monitoring VHF-FM Chan. 13, 14 and 16. Mariners are requested to transit the area with caution. For more details or comments contact Captain Tim O'Donnell at 949-254-5190 or at BEARatSEA@gmail.com. Charts: 18010 18661 18680

The Coast Guard received a report of a sunken vessel in the Sacramento River in approximate position 38-36-21N 121-31-12W. The vessel is approximately 16 feet long, and sits in 16 - 20 feet of water. Mariners are advised to exercise due caution while transiting in the area. For more details or comments contact USCG Sector San Francisco Waterways at 415-399-7443 or SFWaterways@uscg.mil. Chart 18664 LNM: 36/22

RICHMOND-SAN RAFAEL BRIDGE-Concrete/steel repairs and cleaning of the bridge are in progress. Work is being conducted Monday through Friday, 0500 to 1700, until 01 May 23. Temporary underdeck platforms have been installed from the western shore to pier 33 and between piers 43-46 reducing vertical clearance in each span by three feet. The upstream and downstream lower edge of each temporary platform is lighted at night with steady burning red lights (see R-SR_Bridge_Temp_Platform_Lighting.pdf at the end of this notice.) Two 160' X 50' barges and one 110' X 32' barge are being used to assist in the installation of the platforms and for the blasting and painting. One barge has been secured to pier 8 and will be left on-scene, overnight, unmanned. The outboard corners of the barge at pier 8 is lighted at night with steady red lights. Barge "37" and barge "32" can be contacted on VHF-FM Ch. 16, 13 and 14. At no time will the work impede the east or west navigation spans or their auxiliary spans. For conditions at the bridge, mariners can contact the contractor at 860-904-8787 or 443-847-6286. For further information concerning this project contact the Coast Guard Bridge Office at 510-437-3515.

NORTHERN CALIFORNIA-SAN FRANCISCO BAY-BRIDGE SAN MATEO-HAYWARD BRIDGE-Structural repairs to the superstructure of the bridge are complete. Work is continuing on the causeway portion of the bridge, east of pier 38, 0700 to 1530, Monday through Friday, unitl 11 May, 2023. Various size barges will be used during the project, the largest being a 100' X 20' flexifloat barge. During the work day, barges will either be spudded down or tied to the bridge piers, no anchors or anchor line will be utilized. After regular working hours the unmanned barge will be left on-site. For the safety of navigation, the barges can be moved with one-hour advance notice. For conditions at the bridge mariners can contact Golden State Bridge, Inc., on VHF-FM Marine Radio Channels 13, 14, and 16 or by cell phone at 707-246-0725, 925-260-2104, or 925-382-7288. For more details or comments contact the Coast Guard Bridge Office at 510-437-3515.

NORTHERN CALIFORNIA-SAN FRANCISCO BAY-BRIDGE SAN MATEO-HAYWARD BRIDGE - The painting of the steel towers continues. Work is being conducted Monday through Friday, 7am to 12am until June 2024. Temporary worker platforms will be installed around the base of piers 2 to 11 and 28-37, reducing horizontal clearance in each of those spans by 6 feet. Temporary underdeck work platforms will be installed in spans 12-18 and 21-27, reducing the vertical clearance by three feet. Tarpaulins will be used as containment around all pier columns. An Andersen under-bridge below-deck worker access vehicle will be used during the installation of the temporary containment and temporary platforms. At no time will in-water work be conducted in the main navigation span between piers 19-20, and mariners should this span at all times during this project. For conditions at the bridge, mariners can contact the contractor at 407-489-5386, 303-579-1383, or 910-279-3365. For further information contact the Coast Guard Bridge Office at 510-437-3515.

LNM: 27/22

LNM: 01/23

LNM: 49/22

LNM: 36/22

LNM: 16/21

LNM: 20/22

NORTHERN CALIFORNIA-OLD RIVER-HAZARD TO NAVIGATION

NORTHERN CALIFORNIA-PEYTONIA SLOUGH-SUISUN CITY-SUNKEN VESSEL

NORTHERN CALIFORNIA-RICHMOND INNER HARBOR-DREDGE OPERATIONS

NORTHERN CALIFORNIA-SACRAMENTO RIVER-REDUCED VERTICAL CLEARANCE

NORTHERN CALIFORNIA-SAN FRANCISCO BAY-BRIDGE

Chart 18653

NORTHERN CALIFORNIA-SACRAMENTO RIVER-SUNKEN VESSEL

Chart 18656

Chart 18653

NORTHERN CALIFORNIA-SAN FRANCISCO BAY-BRIDGE

NORTHERN CALIFORNIA-SAN FRANCISCO BAY-BRIDGE GOLDEN GATE BRIDGE-Four 54' temporary under deck platforms; two 475' and 2,075' north of the south tower, and two 175' and 675' south of the

Chart 18649

at 415-399-7442. Chart 18653

Chart 18650

37-26-20N 122-59-50W 37-26-20N 122-56-50W 37-22-20N 122-52-50W 37-22-20N 122-59-50W

37-25-20N 123-19-50W 37-25-20N 123-01-50W

Area 1:

Area 2:

Staging Yard

37-57-09N 121-19-55W

Miranda.E.Brumbaugh@uscg.mil. Chart 18649

NORTHERN CALIFORNIA-SAN FRANCISCO BAY-HAZARD TO NAVIGATION There is a potential hazard to navigation in the San Francisco Bay located at 37-54-06N 122-23-56W. The obstruction is an unmarked barge

716-0384. For more details or comments contact the Coast Guard Bridge Office at 510-437-3516.

NORTHERN CALIFORNIA-SAN FRANCISCO BAY-OAKLAND INNER HARBOR-SHOALING

NORTHERN CALIFORNIA-SAN FRANCISCO BAY-DETERIORATING CONCRETE PILINGS

north tower have been installed at the bridge. Temporary platforms reduce vertical clearance at the bridge by no more than 14'. The bridge's maintenance travelers are in use during the project and will remain outboard of the furthest north and furthest south temporary platforms. The temporary platforms and maintenance travelers are lighted at night with all-round red lights (see PlatformLighting_GG_Bridge_14Jun22.pdf at the end of this notice). For navigational safety the maintenance travelers can be moved by contacting the Golden Gate Bridge at 415-923-2220. Work is being conducted Monday through Saturday, 0700-1700 and 2100-0500. For conditions at the bridge, mariners can contact the contractor at 415-

Deteriorating concrete pilings above and below the waterline are present in the vicinity of the the south edge of Southampton Shoal Light (LLNR 5480). Mariners are requested to transit the area with caution. For more details or comments contact LT Miranda Brumbaugh at 510-437-2978 or

mooring platform. Mariners are requested to transit the area with caution. For more details or comments contact Sector San Francisco Waterways

Shoaling has been reported on the south side of Oakland Inner Harbor South Channel in the east passage through the Fruitvale Ave. Bridge. Mariners are requested to transit the area with caution and report any observed changes in shoaling conditions to the San Francisco VTS on VHF-

2023. The operations will be conducted 0.8 nm South of General Anchorage 9 in San Francisco Bay and bounded by the following coordinates:

FM Chan. 14. For more details or comments contact U.S. Coast Guard Sector San Francisco Waterways Management at 415-399-7443.

NORTHERN CALIFORNIA-SAN FRANCISCO BAY-SURVEY OPERATIONS SAILDRONE, INC. is conducting oceanographic survey operations and will operate an Unmanned Surface Vehicles called Saildrone until 31 March,

37-15-20N 123-01-50W 37-15-20N 123-19-50W The saildrone is 30 feet long, 18 feet tall, painted orange with a tri-color light on top and marked SAILDRONE. Mariners are requested to transit the area with caution. For more details or comments contact Saildrone mission control at 510-722-6070. Chart 18649

NORTHERN CALIFORNIA-SAN JOAQUIN RIVER-MARINE CONSTRUCTION Shimmick Construction Company, Inc. (SCCI) is conducting marine construction for the Smith Canal Gate Project in the San Joaquin Deep Water Shipping Channel from 0600 to 1800 Monday through Saturday until 30 Dec 22. Operations will be conducted between the following coordinates: 37-57-31N 121-21-11W 37-57-25N 121-21-08W

Mariners are requested to transit the area with caution. For more details or comments contact Tyler Shell at 510-393-0308. Charts: 18661 18663

BAY FARM ISLAND HIGHWAY AND PEDESTRIAN BRIDGES-The pier protection system at the bridges have deteriorated and may not offer adequate protection for the bridges as well as vessels transiting the bridge. Mariners are urged to transit both bridges with caution. The bridge owner is in the process of designing a replacement pier protection system. For more details or comments contact the Coast Guard Bridge Office at 510-437-3514.

LAUREL STREET BRIDGE- A new water conveyance pipeline is being installed. To conduct the work, a bucket truck on the bridge deck will be utilized to suspend a mobile platform from the side of the bridge, vertical clearance will be temporarily reduced by 6-feet. Work is being conducted Monday through Friday, 7 am to 4:30pm, until 09 January, 2023. There will be no in-water work or equipment used during this project. Mariners are urged to use caution while transiting the bridge. For further information contact the Coast Guard Bridge Office at 510-437-3515. Chart 18685

LNM: 47/22

LNM: 24/22

LNM: 23/15

LNM: 42/22

INM: 16/15

LNM: 51/22

LNM: 28/20

LNM: 31/22

LNM: 46/22

Chart 18649

NORTHERN CALIFORNIA-SAN LORENZO RIVER-BRIDGE

NORTHERN CALIFORNIA-SAN LEANDRO BAY-BRIDGE

NORTHERN CALIFORNIA-SAN PABLO BAY-TORMEY-MARINE CONSTRUCTION

The Dutra Group will be conducting marine construction to the Phillips 66 San Francisco Refinery located West of the Carguinez Bridge from 03 January, 2023 until 31 December, 2023, during daylight hours. Construction will be bounded by the following coordinates: 38-03-22N 122-15-52W 38-03-25N 122-15-33W

38-03-06N 122-15-39W Crane barge 1, along with a work boat, will be conducting operations and monitoring VHF-FM Chan. 9, 16, and 77. Mariners are requested to transit the area with caution. For more details or comments contact Nicholas Dino at 707-389-0505. Charts: 18654 18655

NORTHERN CALIFORNIA-SANTA CRUZ HARBOR-SHOALING There are hazardous and shoaled conditions in the Santa Cruz Harbor Channel Entrance. Mariners transiting the Santa Cruz Harbor should use caution for hazardous conditions of breaking surf and shoaling in the Santa Cruz Harbor entrance that may occur during all surf and tidal conditions. Mariners are highly advised not to transit the Santa Cruz Harbor Channel unless sea and tide conditions are suitable for your vessel's draft. Mariners may view soundings on the Santa Cruz Harbor at https://www.santacruzharbor.org/entrance-soundings. For more details or comments contact the Santa Cruz Harbor at 831-475-6161 or VHF-FM Chan. 9 and 16.

The Santa Cruz Port District is conducting dredging operations in the harbor entrance from 15 November, 2022 until 30 April, 2023. A submerged dredging equipment may be in vicinity of the entrance. All mariners entering the Santa Cruz Harbor are requested to contact the dredge TWIN LAKES on VHF-FM Chan. 8 during working hours of 7:00am to 4:00pm Monday through Friday to obtain safe passage information. For information after hours please contact the Santa Cruz Harbor Patrol at 831-475-6161 or 831-471-1131. Mariners are requested to transit the area with caution. For more details or comments contact Blake Anderson at 831-475-6161.

The California Department of Water Resources advises that will be installing flashboards at the Suisun Marsh salinity control structure, located 2.2 nautical miles from the easterly end of Montezuma Slough at 38-05-36N 121-53-07W. Mariners are advised to use the boat lock. The boat lock signal is a standard traffic light and the operator will monitor VHF-FM Chan. 13. Mariners are requested to transit the area with caution. For more details or comments contact Ian Uecker at 916-574-2991. Chart 18656

The City of San Diego Marine Biology Lab is conducting year-round ocean monitoring sampling in the vicinity of the South Bay Ocean Outfall and Point Loma Ocean Outfall. The Ocean Monitoring Program conducts trawl sampling, benthic sampling with a double Van Veen sediment grab, vertical CTD casts and horizontal tows with an undulating underwater vehicle, ROV surveys and multiple moorings are deployed in the region below. Ocean sampling will be conducted in an area bound by the following coordinates:

32-31-54N 117-11-11W 32-32-10N 117-11-57W 32-32-03N 117-12-06W 32-32-33N 117-11-56W 32-40-10N 117-19-22W 32-40-04N 117-19-34W 32-39-37N 117-19-32W 32-39-56N 117-19-39W 32-40-10N 117-16-55W

38-03-06N 122-15-34W

Chart 18685

The M/V OCEANUS and M/V MONITOR III when in the area will monitor VHF-FM Chan. 16. Mariners are requested to transit the area with caution. For more details or comments contact Adriano Feit at 619-758-2377 or 858-882-7055. Charts: 18765 18772

The U. S. Coast Guard is conducting a Navigational Safety Risk Assessment (NSRA) survey of Mission Bay Anchorage which will remain open until 31 December 22. Anyone interested in participating can do so by using the following link: https://www.research.net/r/MissionBayAnchorage

This questionnaire seeks to obtain data on the navigational safety of Mission Bay Anchorage, as well as other waterway safety concerns. The Coast Guard will use this information to ensure that the aids are serving their intended purpose. The Coast Guard also uses the concerns of waterways users to assist with other or future waterway management decisions. Any interested company or individual wishing to provide recommendations on existing or additional aids to navigation in this area are welcome to participate by submitting a user survey. To receive further information, contact Sector San Diego Waterways, LTJG Kim at shera.s.kim@uscg.mil.

SOUTHERN CALIFORNIA - SAN DIEGO HARBOR ANCHORAGE - NSRA The U. S. Coast Guard is conducting a Navigational Safety Risk Assessment (NSRA) survey of San Diego Harbor Anchorage which will remain open until 31 December 22. Anyone interested in participating can do so by using the following link: https://www.research.net/r/SDHarborAnchorageGrounds

This questionnaire seeks to obtain data on the navigational safety of San Diego Harbor Anchorage, as well as other waterway safety concerns. The

Coast Guard will use this information to ensure that the aids are serving their intended purpose. The Coast Guard also uses the concerns of waterways users to assist with other or future waterway management decisions. Any interested company or individual wishing to provide recommendations on existing or additional aids to navigation in this area are welcome to participate by submitting a user survey. To receive further information, contact Sector San Diego Waterways, LTJG Kim at shera.s.kim@uscq.mil.

LNM: 51/22

LNM: 03/21

LNM: 45/22

LNM: 34/21

LNM: 43/21

NORTHERN CALIFORNIA-SAN PABLO BAY-TORMEY-MARINE CONSTRUCTION

Chart 18685

NORTHERN CALIFORNIA-SUISUN BAY-MONTEZUMA SLOUGH-MARINE CONSTRUCTION

SAN DIEGO-OCEANOGRAPHIC SURVEY-OCEAN MONITORING

NORTHERN CALIFORNIA-SANTA CRUZ-DREDGE OPERATIONS

SOUTHERN CALIFORNIA - MISSION BAY ANCHORAGE - NSRA

LNM: 41/22

Coastal Data Information Program. For questions, contact Ross Timmerman at 619-818-8387.

SOUTHERN CALIFORNIA - SANTA CRUZ - WAVERIDER BUOY A Waverider buoy has been deployed at 36-56-04N 122-02-02W near Santa Cruz, CA. The buoy will be used for wave measurements to aid the

SOUTHERN CALIFORNIA - SAN DIEGO HARBOR SPECIAL ANCHORAGE - NSRA

open until 31 December 22. Anyone interested in participating can do so by using the following link: https://www.research.net/r/SDHarborSpecialAnchorageArea

This questionnaire seeks to obtain data on the navigational safety of San Diego Harbor Special Anchorage, as well as other waterway safety concerns. The Coast Guard will use this information to ensure that the aids are serving their intended purpose. The Coast Guard also uses the concerns of waterways users to assist with other or future waterway management decisions. Any interested company or individual wishing to provide recommendations on existing or additional aids to navigation in this area are welcome to participate by submitting a user survey. To receive further information, contact Sector San Diego Waterways, LTJG Kim at shera.s.kim@uscg.mil.

The U. S. Coast Guard is conducting a Navigational Safety Risk Assessment (NSRA) survey of San Diego Harbor Special Anchorage which will remain

Temp Buoy #9- Fl G 4s Position: 33-43-927N 118-05-981W Temp Buoy #10 Q R

Kiewit-Shea will be conducting marine construction in the Agua Hedionda Outer Lagoon at 33-08-19N 117-20-17W from 05 January, 2023 until 01 April, 2023. Operations will be conducted on the intake structure of the Claude "Bud" Lewis Carlsbad Desalination Plant. The Excavator CAT 345, a 18ft skiff, along with a 24ft push boat will be conducting operations. Mariners are requested to transit the area with caution. For more details or comments contact Jimmy Huynh at 562-321-3027.

comments contact Cindy Wilcox at 818-952-6018.

a week from 01 October, 2022, until 31 January, 2023. DB MORRIS, DB FREYA, Tender PUP, Tender CUB, and Survey Boat RUSTLER will be conducting operations and monitoring VHF-FM Chan. 16 and 67. Materials will be transported through floating, submerged and shore pipeline to the disposal area. Mariners are requested to transit the area with caution. For more details or comments contact DB HR MORRIS at 562-762-5449. Chart 18725 LNM: 35/22

Rincon Consultants Inc. will be conducting marine construction within the Long Beach Harbor at Junipero Beach at 33-45-42N 118-09-51W from 28 November, 2022 until 31 May 2023. A small craft will be on scene constructing a cofferdam during daylight hours. The vessel will be monitoring VHF-FM Chan. 16. Mariners are requested to transit the area with caution. For more details or comments contact Eric Schaad at 559-514-1837.

PIER 400 BRIDGE MODIFICATION- Construction is taking place Monday through Friday, 6am to 4pm, until 31 September, 2023. All in-water equipment and temporary structures will occur within the two existing bridges, and will not impact marine traffic in the area. For conditions at the work site, contact 714-536-9553 or 510-846-0325. For further information contact the Coast Guard Bridge Office at 510-437-3461.

SOUTHERN CALIFORNIA-LOS ANGELES/LONG BEACH HARBOR-BRIDGE VINCENT THOMAS BRIDGE-The 180' temporary platform has been relocated just west of the east tower and reduces vertical clearance of the bridge by 5.5 feet and painting of the bridge has resumed and will migrate west. The upstream and downstream corners and every 50' along the upstream and downstream side of the platform is lighted at night with steady burning red lights (see V_Thomas_Platform_Lighting1.pdf at the end of this notice). Work will take place during daylight hours, Monday through Friday. For conditions at the bridge mariners can contact 213-479-4138, 213-479-1144 or 310-261-9552. For more details or comments contact the Coast Guard Bridge Office at 510-437-3516.

LNM: 30/22

Chart 18749

SOUTHERN CALIFORNIA-LONG BEACH HARBOR-MARINE CONSTRUCTION

Chart 18749

Position: 33-44-077N 118-05-862W

SOUTHERN CALIFORNIA- ANAHEIM BAY- TEMPORARY BUOYS

The U.S. Coast Guard has established temporary Buoys in Anaheim Bay at the following locations.

Temp Buoy #13 Fl G 4s Position: 33-44-211N 118-05-799W For more details or comments contact LT Miranda Brumbaugh at 510-437-2978 or Miranda.E.Brumbaugh@uscg.mil.

Charts: 18746 18749

Chart 18774

Chart 18740

Position: 33-43-963N 118-05-818 Temp Buoy #11 FL G 4s

Chart 18685

SOUTHERN CALIFORNIA-CARLSBAD-MARINE CONSTRUCTION

SOUTHERN CALIFORNIA-CATALINA ISLAND-BUOY DEPLOYMENT Marine BioEnergy INC. will deploy a yellow research buoy on 29 November, 2022 near Catalina Island, CA with the characteristics of FI Y 4s at 33-28-21N 118-29-33W. The buoy will be deployed until 29 May, 2023. Mariners are requested to transit the area with caution. For more details or

SOUTHERN CALIFORNIA-CHANNEL ISLANDS-DREDGE OPERATIONS Manson Construction Co. is conducting dredging operations of the Channel Islands Harbor Entrance at 34-09-21N 119-13-46W, 24 hrs a day, 7 days

Chart 18751 LNM: 46/22

SOUTHERN CALIFORNIA-LOS ANGELES/LONG BEACH HARBOR-BRIDGE

LNM: 41/22

LNM: 33/22

LNM: 41/22

LNM: 52/22

LNM: 29/22

LNM: 47/22

LNM: 26/22

Morro Bay Breakwater Light (LLNR 240) sound signal has been replaced with a Mariner Radio Activated Sound Signal (MRASS). The sound signal can be activated by keying the microphone 6 times within 10 seconds on VHF-FM Chan. 83A and will sound 1 blast every 30 seconds for 15 minutes. Charts: 18700 18703 INM: 42/22

R.E. Staite Engineering Inc. will be conducting dredging at Naval Base Point Loma, centered at 32-41-16N 117-14-17W, until 31 March, 2023. Vessels DB POINT LOMA, DB WILLIAM F and DB PALOMAR will be performing dredging operations with scows HAROLD M, CLARENCE D, ROB P and MIKE J, along with push boat JEANIE R, crew boat JOHN DRAKE and RES survey boat in conjunction with tugs KILLEEN and CUYAMACA. All equipment will be monitoring VHF-FM Chan. 16. Mariners are reminded to observe all established Security Zones, and are urged to transit at their slowest safe speed to minimize wake and proceed with caution after passing arrangements have been made. For more details or comments contact project manager Erick Myers at 619-233-0178 or Christopher Ramos at 619-221-7236.

SOUTHERN CALIFORNIA-NAVAL BASE POINT LOMA-MARINE CONSTRUCTION-DREDGE OPERATIONS R.E. Staite Engineering Inc. will conduct marine construction and dredging operations at Naval Base Point Loma behind the 151 Fuel Pier at 32-41-59N 117-14-13W from 01 October, 2022 until 31 March, 2023. Vessels DB PALOMAR, DB POINT LOMA, DB WILLIAM F, push boat JENIE R, crew boat JOHN DRAKE along with tugs KILLEEN, CUYAMACA and 04 scows will conduct operations. All vessels will monitor VHF-FM Chan. 16. All dredged materials will be disposed of at LA-5. Mariners are requested to transit the area with caution. For more details or comments contact Erick Myers at 619-233-0178.

SOUTHERN CALIFORNIA-OFFSHORE HUNTINGTON BEACH-DIVE OPERATIONS Aqueos Corporation will be conducting offshore 24 hrs a day dive operations from 17 January, 2022 until 13 February, 2023. Operations will be conducted at two sites between the following coordinates: Site 1:

33-40-18N 118-01-47W and 33-40-11N 118-01-53W The M/V DANNY C (call sign WBE 8593) will be using temporary moorings at 33-40-23N 118-01-58W and 33-40-21N 118-02-01W. M/V DANNY C will be monitoring VHF-FM Chan. 16 and can be reached at 805-895-9005. Mariners are requested to transit the area with caution. For more details or comments contact project manager Jason Smith at 805-205-3156.

SOUTHERN CALIFORNIA-OFFSHORE LONG BEACH-SURVEY OPERATIONS FUGRO USA MARINE INC. will be conducting a side scan sonar survey from 16 January, 2023 until 31 January, 2023. M/V PELAGOS will conduct survey operations during daylight hours offshore of Long Beach, CA within the following coordinates:

The vessel will have limited maneuverability during operations. M/V PELAGOS will be monitoring VHF-FM Chan. 16. Mariners are requested to transit the area with caution. For more details or comments contact Cindy Pratt at 805-289-3807.

FUGRO SUPPORTER (call sign Č6EC3) will be conducting operations between 35-05-50N 120-40-37W and 34-29-03N 121-20-34W. Mariners are requested to transit the area with caution. For more details or comments contact the FUGRO SUPPORTER at captain@spr.fugro.com. Chart 18700 INM: 52/22

Larison Contracting will be conducting repair and replacement of rock revetment in Oxnard CA at 34-10-03 N 119-13-31 W until 12 June, 2023. Operation will be monitoring VHF-FM Chan. 16. Mariners are requested to transit at a safe speed to minimize wake and proceed with caution after making passing arrangements. For more information, contact Michael Tripp at 562-427-1900.

SOUTHERN CALIFORNIA-POINT CONCEPTION-CHANNEL ISLANDS-GEOPHYSICAL SURVEYS The Scripps Institution of Oceanography R/V SALLY RIDE (Call Sign WSAF) will be conducting 24-hour geophysical surveys from 4 January, 2023 until 11 January, 2023. Operations will be conducted at the following coordinates:

Isla Vista: 34-22-00N 119-50-00W

Point Conception: 34-28-00N 120-31-00W

San Dieguito Lagoon: 32-58-00N 117-18-00W

The R/V SALLY RIDE will be monitoring VHF-FM Chan. 13 and 16. Mariners are requested to transit the area with caution. For more details or comments contact Margaret Morris at 573-680-3303 or Captain Wes Hill 619-806-2369. Charts: 18720 18740

SOUTHERN CALIFORNIA-POINT CONCEPTION-NOAA BUOY DEPLOYMENT

NOAA's Pacific Marine Environmental Laboratory deployed a buoy 11 nautical miles due west of Point Conception, CA. at 34-27-31N 120-41-10W. The buoy named Harvest 22 has a yellow top with gray sides and a flashing amber light every 4 seconds. Mariners are advised to use due caution

LNM: 40/22

LNM: 41/22

LNM: 01/23

LNM: 01/23

LNM: 45/22

LNM: 51/22

SOUTHERN CALIFORNIA-MORRO BAY BREAKWATER LIGHT-SOUND SIGNAL CHANGE

SOUTHERN CALIFORNIA-NAVAL BASE POINT LOMA-DREDGE OPERATIONS

Chart 18746

33-34-49N 118-08-47W 33-34-57N 118-07-06W 33-40-56N 118-05-22W 33-44-41N 118-08-22W 33-45-40N 118-11-24W

33-40-20N 118-01-45W and 33-40-15N 118-01-50W

Chart 18773

Chart 18773

Site 2:

33-45-12N 118-11-44W 33-41-00N 118-06-51W

Charts: 18746 18749 18751

Fugro Marine will be conducting underwater cable surveys offshore Port Hueneme, CA from 21 December, 2022 until 01 February, 2023. R/V

SOUTHERN CALIFORNIA-OXNARD-ROCK REVETMENT REPAIR

SOUTHERN CALIFORNIA-OFFSHORE PORT HUENEME-SURVEY OPERTATIONS

Chart 18725

Northern Channel Islands: 34-05-00N 120-25-00W

SOUTHERN CALIFORNIA-POINT CONCEPTION-NOAA BUOY DEPLOYMENT when transiting this area. For more details or comments contact Cabot Zucker at 425-477-9554.

SOUTHERN CALIFORNIA-PORT OF LONG BEACH-MARINE CONSTRUCTION Dutra Construction Company will be conducting marine construction and dredging operations of Wharf H at the Port of Long Beach from 01 November, 2022 until 01 June, 2023. Barge WILLIAM F will be monitoring VHF-FM Chan. 16 and 82. Mariners are requested to transit the area with caution. For more details or comments contact Andrew Hunt at 415-847-6640.

SOUTHERN CALIFORNIA-PORT OF LONG BEACH-MARINE CONSTRUCTION Connolly-Pacific will conduct marine construction to the ramp at Pier G in the Port of Long Beach from 8:30am to 6:30pm until 28 February, 2023. DB LOS ANGELES and tug DURANGO will be conducting construction. DB LOS ANGELES will use anchor buoys to be positioned near the ramp. All vessels will be monitoring VHF-FM Chan 13, 16 and 80Å. Mariners are requested to transit the area with caution. For more details or comments contact Justin Chin Wong at 562-437-2831.

SOUTHERN CALIFORNIA-SAN DIEGO BAY-BRIDGE CORONADO BAY BRIDGE MAINTENANCE-Scaffolding installed between piers 11-12, 12-13, and 13-14, reduces vertical clearance by more than 8'. The upstream and downstream lower edges of the scaffolding are lighted at night with red lights. For more details or comments contact the Coast Guard Bridge Office at 510-437-3461.

SOUTHERN CALIFORNIA-SAN DIEGO BAY-DIVE OPERATIONS Merkel & Associates will be conducting dive operations in San Diego, CA between the Coronado ferry landing and the Embarcadero from 09 January, 2023 until 13 January, 2023. The survey will be conducted on two pipelines which will be located between the following coordinates: Pipeline number 1:

32-41-57N 117-10-10W and 32-42-22N 117-10-07W The Survey vessel OK1 (call sign CF3862UC) and a support vessel (call sign CF9883pv) will be monitoring VHF-FM Chan. 16. Mariners are requested to transit the area with caution. For more details or comments contact Keith Merkel at 858-560-5465.

SOUTHERN CALIFORNIA-SAN DIEGO BAY-MARINE CONSTRUCTION R.E. Staite Engineering Inc. will conduct marine construction at Naval Base Point Loma piers 5000 at 32-41-16N 117-14-17W from 16 September, 2022 until 31 March, 2023. Vessels DB PALOMAR, DB POINT LOMA, DB WILLIAM F, push boat JEANIE R, crew boat JOHN DRAKE along with tugs KILLEEN, CUYAMACA and 04 scows will conduct operations. All vessels will monitor VHF-FM Chan. 16. Mariners are requested to transit the area with caution. For more details or comments contact Erick Myers at 619-233-0178 or Christopher Ramos at 619-221-7236.

R.E. Staite Engineering Inc. will conduct marine construction at Naval Base Point Loma at 32-41-33N 117-14-22W from 16 September, 2022 until 31 March, 2023. Vessels DB PALOMAR, DB POINT LOMA, RES 180, crew boat JOHN DRAKE, along with tug CUYAMACA will conduct operations. All vessels will be monitoring VHF-FM Chan. 16. Mariners are requested to transit the area with caution. For more details or comments contact Erick Myers at 619-233-0178.

The Cortez Racing Association (CRA) will sponsor the CRA Winter Regatta on 21 January, 2023 from 10:00am to 5:00pm. The regatta will consist of 40 sailboats starting near Harbor Island, proceeding to San Diego Bay Channel Lighted Buoy 16 (LLNR 1620), continuing to San Diego Bay Channel Lighted Buoy 28 (LLNR 1980), and finishing back at Harbor Island. Mariners are requested to transit the area with caution. For more details or comments contact Dale Greaney at 760-470-1730.

WEST MISSION BAY DRIVE BRIDGE-The City of San Diego is replacing the existing bridge. A temporary work trestle, providing a vertical clearance of 8' over Mean Sea Level is in place. Scheduled completion date of the bridge replacement project is March 2023. Mariners are urged to use caution while navigating the replacement bridge work site. For more details or comments contact the Coast Guard Bridge Office at 510-437-3461.

R.E. Staite Engineering Inc. will be conducting dredging operations of Scripps Institute of Oceanography MARFAC located in San Diego, CA, at 32-42-19N 117-14-05W from 1 December, 2022 until 31 January, 2023. Vessels DB POINT LOMA, DB WILLIAM F and DB PALOMAR will be performing dredging operations with scows HAROLD M, CLARENCE D, ROB P and MIKE J, along with push boat JEANIE R, crew boat JOHN DRAKE and RES survey boat in conjunction with tugs KILLEEN and CUYAMACA. All equipment will VHF-FM Chan. 16. Mariners are requested to transit the area with caution. For more details or comments contact Erick Myers at 619-233-0178.

The U.S. Navy will be conducting operations from 12:00am on 18 January, 2023 until 11:59pm on 26 January, 2023, 5 NM west of Point Loma. Research operations will be conducted deploying Unmanned Surface Vessels (USVs) from RHIBAYE, a 30ft research vessel. RHIBAYE will be monitoring VHF-FM Chan. 16. Mariners are requested to transit the area with caution. For more details or comments contact Bobby Rocha at 510-

LNM: 41/22

LNM: 13/22

LNM: 28/22

LNM: 13/20

LNM: 52/22

LNM: 41/22

LNM: 32/22

LNM: 01/23

LNM: 44/22

LNM: 46/22

Chart 18751

Charts: 18772 18773

32-42-02N 117-10-26W and 32-42-30N 117-10-17W

SOUTHERN CALIFORNIA-SAN DIEGO BAY-MARINE CONSTRUCTION

SOUTHERN CALIFORNIA-SAN DIEGO BAY-MARINE EVENT

SOUTHERN CALIFORNIA-SAN DIEGO RIVER-BRIDGE

SOUTHERN CALIFORNIA-SAN DIEGO-DREDGE OPERATIONS

SOUTHERN CALIFORNIA-SAN DIEGO-SURFACE OPERATIONS

Chart 18773

Pipeline number 2:

Chart 18773

Chart 18773

Charts: 18749 18751

Chart 18773

Chart 18765

Chart 18773

SOUTHERN CALIFORNIA-SAN DIEGO-SURFACE OPERATIONS

Chart 18720

34-40-00N 120-40-00W 34-40-00N 120-17-00W 34-27-00N 120-17-00W 34-08-00N 120-05-00W 32-40-00N 119-25-00W 32-40-00N 119-31-00W 33-18-00N 119-52-00W 33-55-00N 120-17-00W 34-22-00N 120-34-00W

Charts: 18700 18720 18740

SOUTHERN CALIFORNIA-SAN JOSE CREEK/GOLETA SLOUGH-BRIDGE STATE ROUTE 217 (WARD MEMORIAL BLVD) BRIDGE- Caltrans will conduct bird exclusion work at the bridge from 4 January, 2023 to 15 February,

SOUTHERN CALIFORNIA-SAN NICHOLAS ISLAND-ATMOSPHERIC BUOY DEPLOYMENT Naval Air Systems Command has deployed an atmospheric sampling buoy 1.5 miles Northeast of San Nicolas Island at 33-18-00N 119-30-55W. The

SOUTHERN CALIFORNIA-TWO HARBORS-CATALINA ISLAND-BUOY DEPLOYMENT

Charts: 18746 18757 LNM: 46/22 SOUTHERN CALIFORNIA-VANDENBERG AFB-HAZARDOUS OPERATIONS

2023, utilizing small boats underneath the bridge to install bird netting. Mariners are urged to transit with caution. For more information, contact

yellow buoy FI Y 3s, is 6 feet above the waterline and 2 feet in diameter. Mariners are requested to transit the area with caution. For more details

Marine BioEnergy INC. will be conducting biomass research from 17 November, 2022 until 15 May, 2023 at 33-28-12N 118-29-33W. The R/V SEA SCOUT will be deploying a yellow buoy with a light characteristic of FI Y 4s to study the growth of kelp in the area. Mariners are requested to transit

Hazardous operations will be conducted from Vandenberg AFB, CA starting at 07:49pm on 08 January, 2023 until 9:43pm on 12 January, 2023.

the area with caution. For more details or comments contact Cindy Wilcox at 818-952-6018.

UTAH - LAKE POWELL ANCHORAGE - NSRA

34-33-00N 120-38-00W (CLOSING THE FIRST POINT)

https://www.research.net/r/LakePowellAnchorage

606-8825 or Frontier Control on VHF-FM Chan. 06 or 16.

Hazardous operation areas are bounded by the following coordinates:

Guard will use this information to ensure that the aids are serving their intended purpose. The Coast Guard also uses the concerns of waterways users to assist with other or future waterway management decisions. Any interested company or individual wishing to provide recommendations on existing or additional aids to navigation in this area are welcome to participate by submitting a user survey. To receive further information, contact Sector San Diego Waterways, LTJG Kim at shera.s.kim@uscg.mil.

This questionnaire seeks to obtain data on the navigational safety of Lake Powell Anchorage, as well as other waterway safety concerns. The Coast

Mariners are advised to remain clear of these areas for the duration of operations. For more details or comments contact Vandenberg AFB at 805-

(1)(2)(3)(4)(5)(6)(7)(8) Remarks Name and Location Position Structure No. Characteristic Height Range PUBLICATION CORRECTIONS ANNOUNCEMENT – U.S. Coast Pilot® 7 and U.S. Coast Pilot® -NEW EDITIONS-Spring 2022 PUBLICATION-National Oceanic Atmospheric Administration (NOAA) - U.S. Coast Pilot 7, Pacific Coast:

LNM: 52/22

LNM: 01/23

LNM: 39/22

LNM: 01/23

LNM: 41/22

ANNOUNCEMENT - U.S. Coast Pilot® 7 and U.S. Coast Pilot® 10 - NEW EDITIONS - Spring 2020

California, 54th Edition, 2022, has been issued and is ready for free download and weekly updates at

www.nauticalcharts.noaa.gov/publications/coast-pilot/index.html.

Only Print-on-Demand (POD) bound copies are available for purchase; visit nauticalcharts.noaa.gov/publications/print-agents.html#coast-pilot. The 2022 Edition cancels the preceding 2021 Edition, and incorporates all previous corrections.

LNM: 21/22

366-2000.

Chart 18740

the Coast Guard Bridge Office at 510-437-3461.

or comments contact Kyle Edwards at 805-989-0672.

The U. S. Coast Guard is conducting a Navigational Safety Risk Assessment (NSRA) survey of Lake Powell Anchorage which will remain open until 31 December 22. Anyone interested in participating can do so by using the following link:

An Asterisk *, indicates the column in which a correction has been made to new information

None

SECTION VIII - LIGHT LIST CORRECTIONS

| U.S Coast Pilot 7 will be divided into two editions in the spring 2020 due to its large size. The following are the projection issued on the same date and ready for free download and weekly updates on June 9, 2020, at nauticalcharts.noaa.gov/publications/coast-pilot/index.html. | ected new | v editions that will be |
|--|---------------------|---------------------------|
| PUBLICATION–National Oceanic Atmospheric Administration (NOAA) – U.S. Coast Pilot 7, Pacific Coast: California 52nd Edition, 2020 | | |
| PUBLICATION–National Oceanic Atmospheric Administration (NOAA) – U.S. Coast Pilot 10, Pacific Coast: Oregon, Washington, Hawaii and Pacific Islands 1st Edition, 2020 | | |
| Only Print-on-Demand bound copies are available for purchase; visit nauticalcharts.noaa.gov/publications/print-agents.html#coast-pilot | | |
| For any questions or comments; visit nauticalcharts.noaa.gov/customer-service/assist/ | | |
| NOAA Office of Coast Survey's Nautical Publications Branch April 2020 | | |
| | LNM: 1 | 8/20 |
| ENCLOSURES | | |
| REPORT OF DELAY AT DRAWBRIDGE | | |
| Delay_Report_11-2017.pdf Use link above to Report a Delay at a Drawbridge. | LNM: | 06/07 |
| | | |
| SOUTHERN CALIFORNIA-PORTS OF LOS ANGELES/LONG BEACH-LA/LB HARBOR-BRIDGE | | |
| V_Thomas_Platform_Lighting1.pdf See link above for platform lighting for Vincent Thomas Bridge. | LNM: | 28/19 |
| NORTHERN CALIFORNIA-DELTA & RIVERS-AMERICAN RIVER-BRIDGE | | |
| AmRiv_SiltCurtain_BargeLocation.pdf | | |
| CAPITAL CITY HWY (ROUTE 51) BRIDGE-See link above for barge and silt curtain locations. | LNM: | 22/22 |
| NORTHERN CALIFORNIA-DELTA & RIVERS-SACRAMENTO RIVER-BRIDGE | | |
| RVBridge_PlatformCable_Lighting.pdf | | |
| RIO VISTA DRAWBRIDGE-See enclosure above for temporary platform location and lighting. | LNM: | 22/20 |
| NORTHERN CALIFORNIA-SAN FRANCISCO BAY-BRIDGE | | |
| PlatformLighting_GG_Bridge_14Jun22.pdf | | |
| GOLDEN GATE BRIDGE-Temporary Platform Location and Lighting revised 14 June, 2022. | LNM: | 24/22 |
| NORTHERN CALIFORNIA-DELTA & RIVERS-MOKELUMNE RIVER-BRIDGE | | |
| MokeRiverBridge_RehabBargeLights.pdf MOKELUMNE RIVER BRIDGE (HWY 12)-See link above for typical barge and buoy lighting and location during reh | abilitatior LNM: | n project. 48/22 |
| | | , |
| NORTHERN CALIFORNIA-DELTA & RIVERS-SACRAMENTO RIVER-BRIDGE | | |
| ButteConstructionLighitng-BuoyLine.pdf REPLACEMENT BUTTE CITY BRIDGE-See link above for temporary construction trestle and lighting and proposed | buoy line LNM: | 36/22 |
| NORTHERN CALIFORNIA-DELTA & RIVERS-SAN JOAQUIN RIVER-BRIDGE | | |
| TemporaryBridge_FalseworkLighting.pdf CROWS LANDING REPLACEMENT-See link above for temporary falsework, temporary bridge, the temporary navig | jation cha | annel during construction |
| with navigation lighting plan. | LNM: | 36/22 |

| RockAccessPad_Lighting.pdf NEW LAUGHLIN-BULLHEAD CITY BRIDGE-See link above for temporary rock access pad, pier and silt curtian anchor lig LNN | | and configuration. 50/22 |
|--|----|-----------------------------|
| NORTHERN CALIFORNIA-DELTA & RIVERS-OLD RIVER-BRIDGE | | |
| BNSF_OldRiver_Barge_Lighting.pdf See link above. | | |
| LNM | M: | 13/22 |
| NORTHERN CALIFORNIA-DELTA & RIVERS-OLD RIVER-BRIDGE OldRiver_Barge_Lighting_Plan.pdf CA ROUTE 4 BRIDGE-See link above for typical barge lighting and location during rehabilitation project. | M: | 44/22 |
| NORTHERN CALIFORNIA-SAN FRANCISCO BAY-BRIDGE R-SR Bridge Temp Platform Lighting.pdf | | |
| RICHMOND-SAN RAFAEL BRIDGE- See link above for temporary underdeck platform lighting for concrete and steel repaired LNN | | 48/21 |

NEVADA-ARIZONA-COLORADO RIVER-BRIDGE


THE LOCAL NOTICE TO MARINERS IS AVAILABLE ON THE WORLD WIDE WEB AT HTTPS://WWW.NAVCEN.USCG.GOV

W. J. George, CDR U.S. Coast Guard Chief Waterways Management Branch

U.S. COAST GUARD REPORT OF DELAY AT DRAWBRIDGE PER 33 CFR 117.5

| BRIDGE NAME: | DATE: | |
|--|--|-----------|
| MILE :WATERWAY: | | |
| 1. Name/ Type of Vessel: | Direction of Travel : | |
| 2. Vessel Owner (Name): | | |
| (Address): | | |
| 3. Name of Pilot (if applicable): | | |
| (Address): | | |
| 4. Time vessel signaled for bridge openi | ing: | |
| 5. Location of vessel when signal was g | given: | |
| 6. Time and location of vessel when del | lay began: | |
| | () Radio () Sound () Visual. | |
| (If sound or visual signal was used, spe | pecify:) | |
| 8. Time bridge operator acknowledged s | signal: | |
| 9. Method of bridge operator acknowled | dgement: () Radio () Sound () Visual | |
| (If sound or visual signal was used, spe | pecify:) | |
| 10. Did bridge operator acknowledgeme () Could be opened immediately? () Could not be opened immediate | ? | |
| 11. If land traffic crossed the bridge: | | |
| Time land traffic started across the b | pridge | |
| | e bridge | |
| | | |
| Duration land traffic stopped on the b | bridge | |
| 12. Time drawbridge opened for navigation | ntion | |
| 13. Additional comments: | | |
| I certify the above information is true to t in levying fines against the bridge owner. | the best of my knowledge and understand this statement may be used by the U.S. Coa | ıst Guard |
| Signature | | |
| Telephone | | |
| Mariners may complete and return to: | | |
| Commander (dpw) Eleventh Coast Guard District Coast Guard Island, Building 50-2 Alameda, CA 94501-5100 Attn: Bridge Office | Fax: (510) 437-5836Email: Carl.T.Hausner@uscg.mil | |
| Questions? Please contact: Carl Hausner Office: (510) 437-3516 Cell: (510) 219-4366 | r, Bridge Administrator, Eleventh Coast Guard District | |

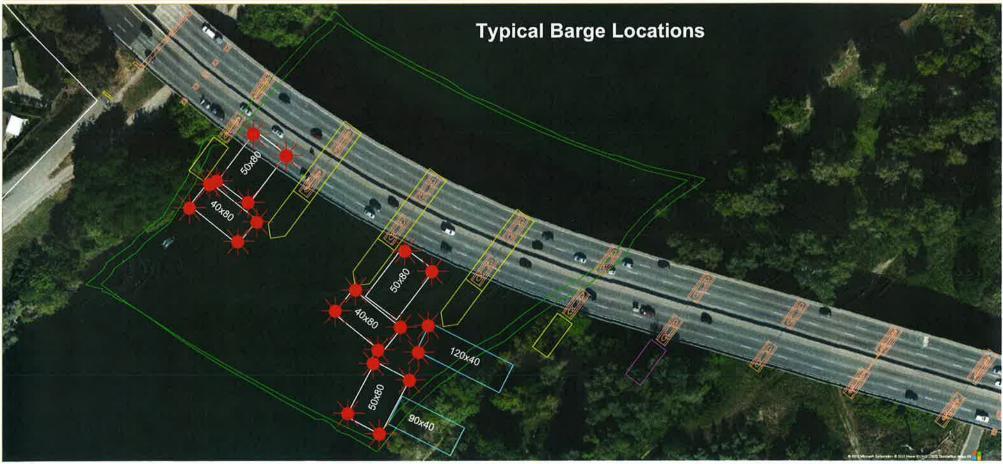
Mariners are reminded not to require bridge openings for appurtenances nonessential to navigation, per 33 CFR 117.11




A 180 foot long under deck temporary platform will reduce vertical clearance by 5' 4". Each corner and every 50 feet along the the upstream and downstream side of the platform will lighted at night with steady burning red lights visible at 2000 yards by approaching vessels. In a duration of 1-year the platform will progress from the western channel margin light to 250' west of the centerline of the bridge.


<u>Rehabilitation and Modification Project</u> Capital City (CA Route 51) Bridge, Mile 4.0, American River

Typical Barge Location and Typical Barge Lighting



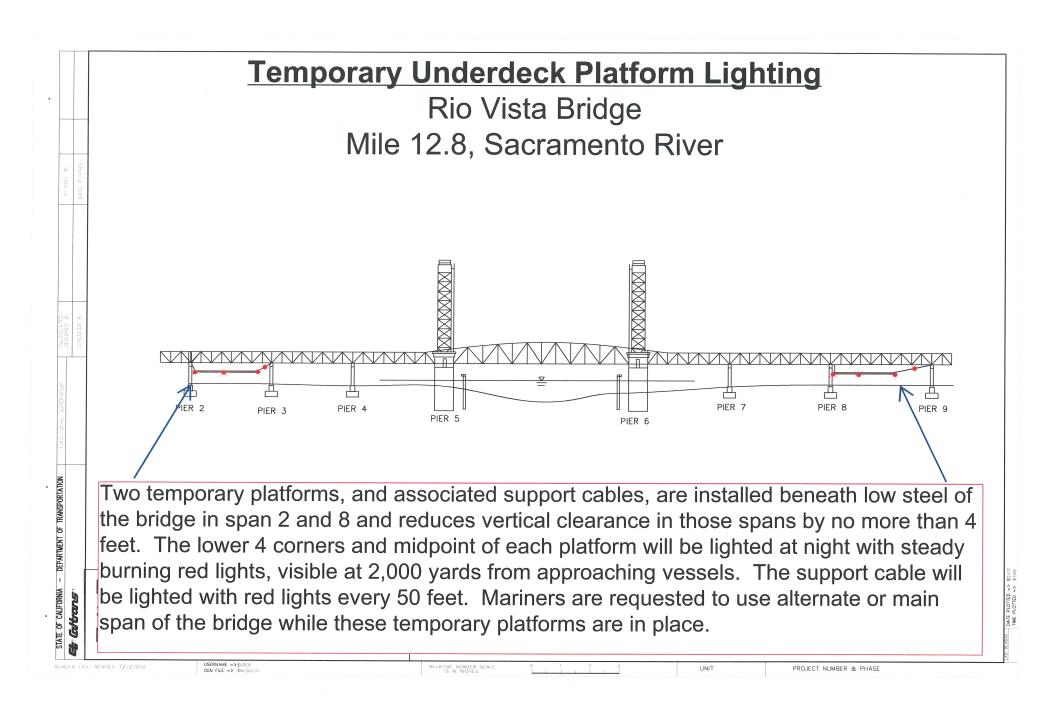
Each corner of each barge is lighted at night with steady burning all-round red light, visible at 2,000 by approaching vessels. All vessels transiting the project area should use extreme caution. Turbidity curtians will be placed at different locations during the project. The next four diagrams show the proposed location of the curtains.

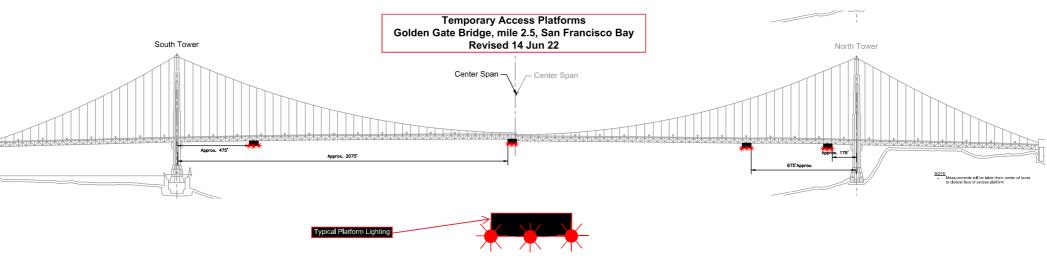








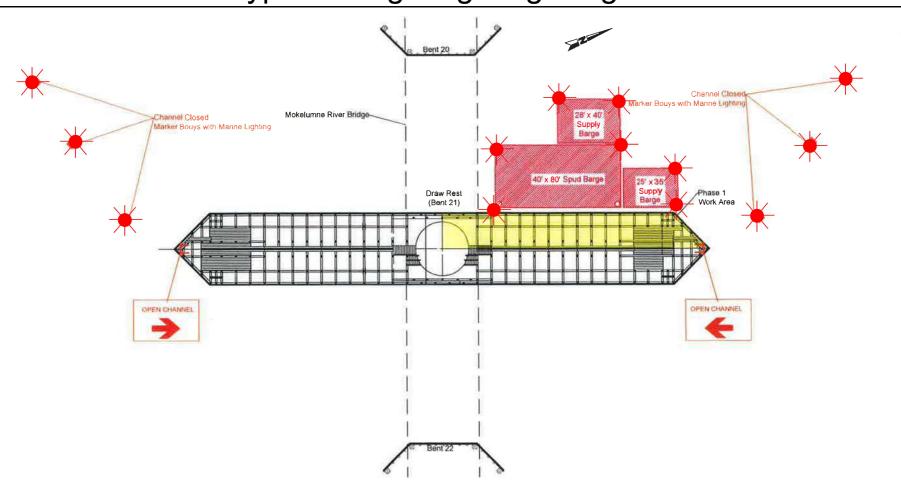




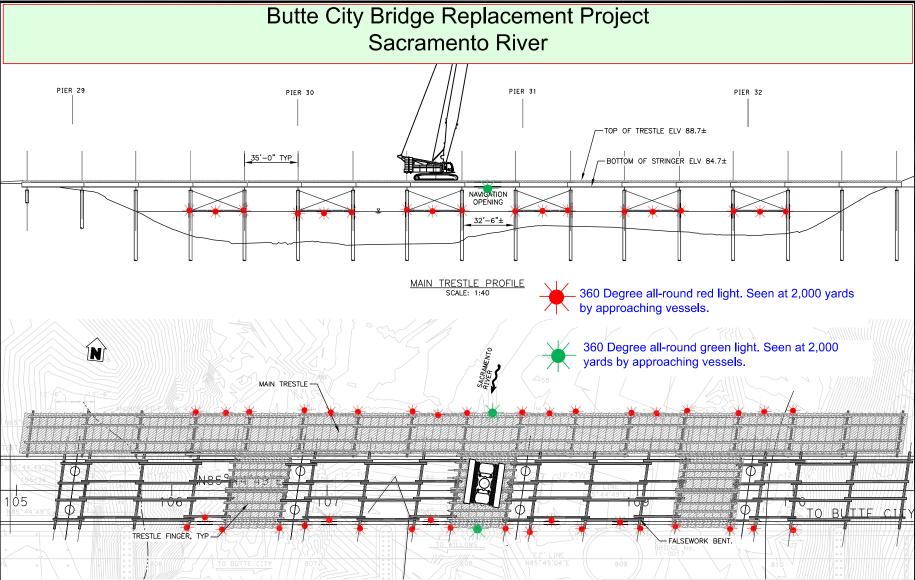
Four 54 ft wide temporary platforms are installed in the main span below low steel of the bridge, in relation to centerline of the span; two south of the north tower and two north of the south tower, reducing vertical clearance by no more than 14 feet. The upstream and downstream lower edges of the temporary platforms will be lighted at night with steady burning red lights visible at 2,000 yards by approaching vessels.

Rehabilitation CA Route 12 Bridge, Mile 3.0, Mokelumne River

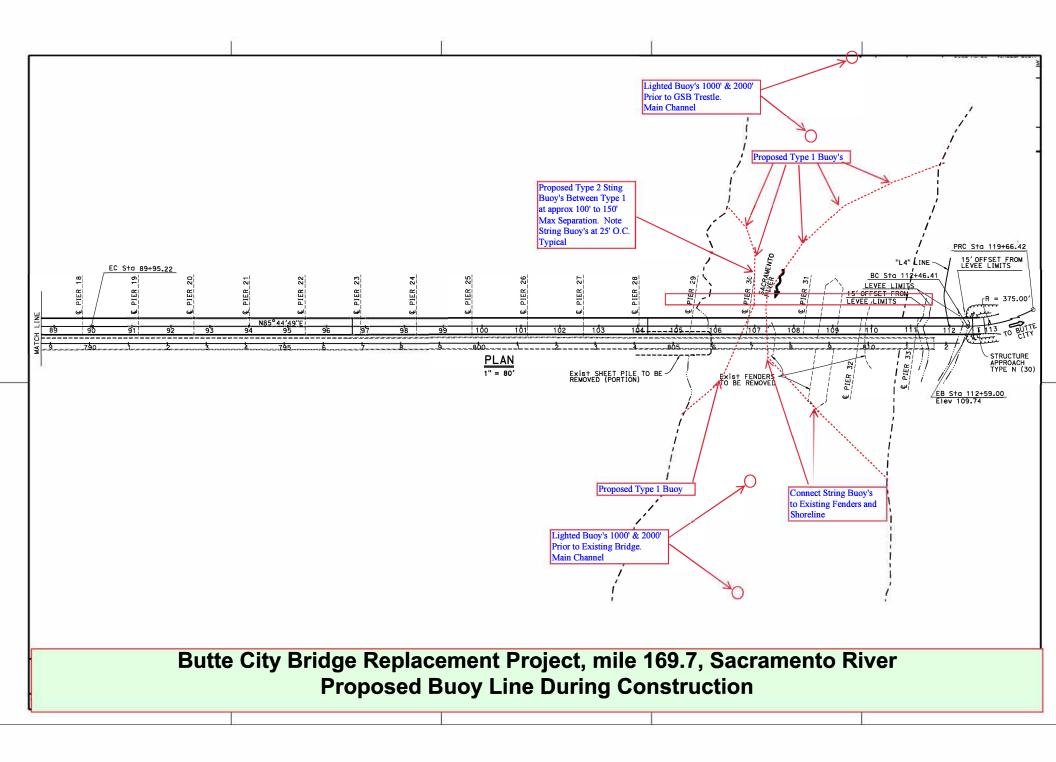
Typical Barge Lighting Diagram

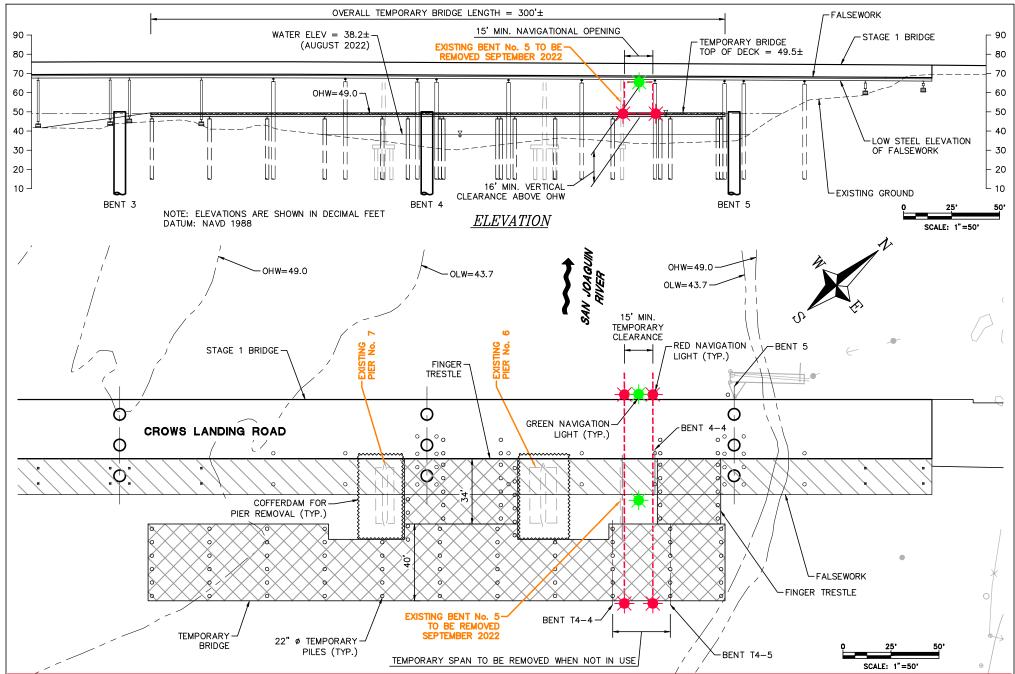


Each corner of each barge is lighted with fixed red lights visible at 2,000 yards by approaching vessels. The barge configuration and bouy locations will change areas throughout the project.



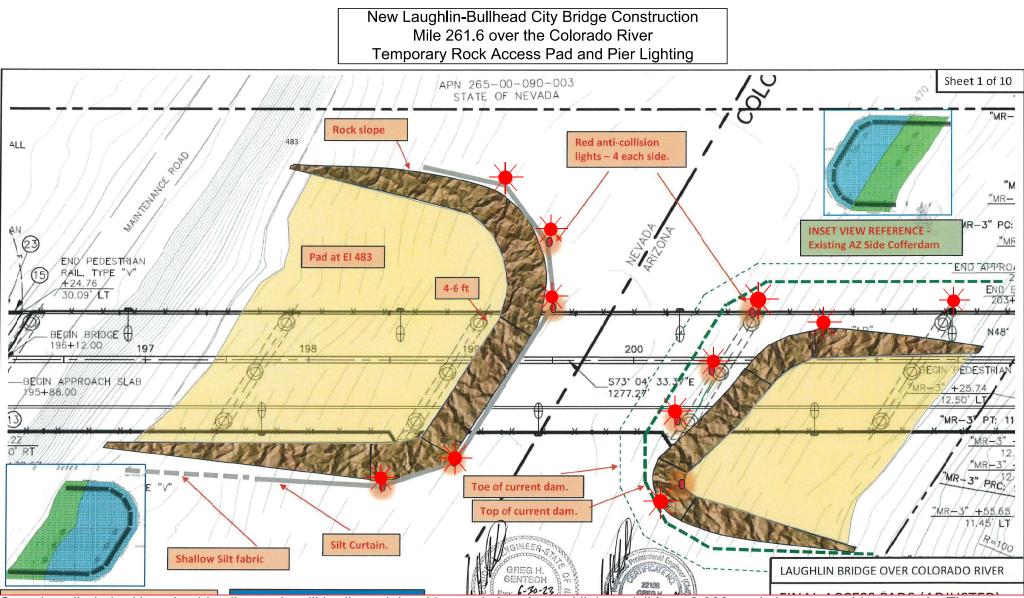
The upriver and downriver ends of the trestle piles and crossbeams are lighted at night with steady burning red lights. The upriver and downriver low steel of the temporary navigation span, in the center of the river, is lighted at night with steady burning green lights, which identifies the center of the temporary navigation span.






Temporary Navigation Lighting-Crows Landing Bridge Replacement Project - San Joaquin River

The temporary bridge, the replacement bridge and existing bridge will be lighted at night with two red lights marking the temporary navigation channel. The temporary falsework will be lighted, upriver and downriver, with green lights marking the center of the temporary navigation channel. During construction the temporary navigation channel will provide a horizontal clearance of 15 feet and a vertical clearance at Ordinary High Water of 16 feet.

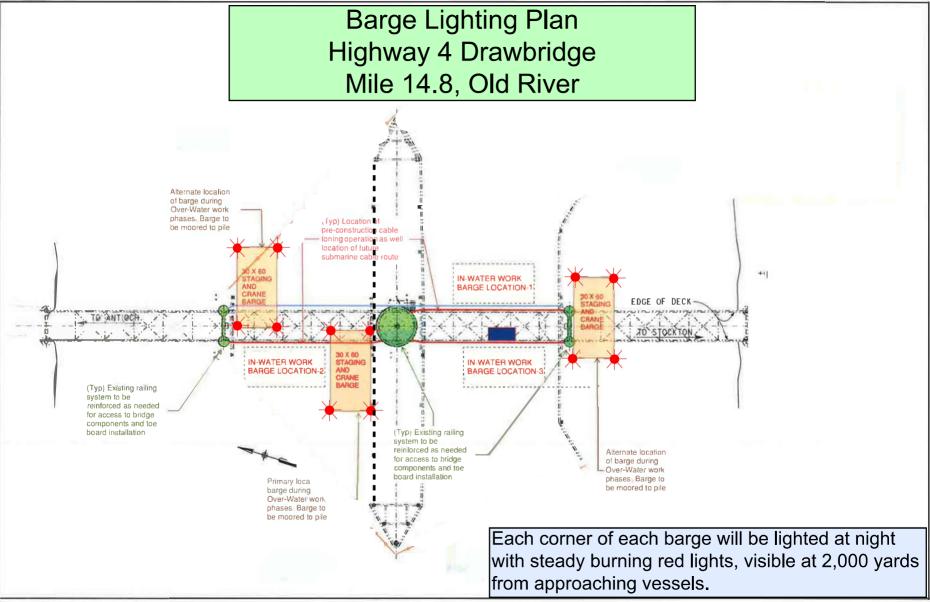


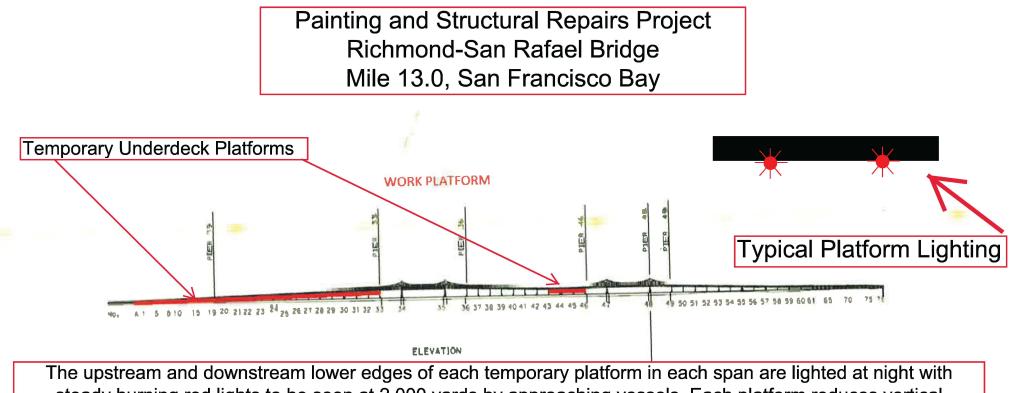
Once installed, the Nevada side silt curtain will be lit at night with steady burning red lights, visible at 2,000 yards by approaching vessels. The Arizona side exposed bridge piers and upstream and downstream ends of the rock access pad will be lit at night with steady burning red lights, visible at 2,000 yards by approaching vessels. There will be approximately 117 feet of horizontal clearance from the face of the silt curtain to the face of the Arizona side pier, in the center of the river.



During working hours the barges will be in the main span of the bridge. The barges can be moved for navigational safety upon request with one hour advance notice. After normal working hours the barges will be moored behind the wing-walls of the pier protection system and each corner of each barge will be lighted at night with steady burning red lights.

Enclosure (1)





steady burning red lights to be seen at 2,000 yards by approaching vessels. Each platform reduces vertical clearance by no more than 3 feet.